

Central Coast Council

Planning Proposal
Central Coast Deferred Lands
Review of Environmental Zones for the Deferred Lands

File No: PP-2022-3770

October 23



Planning Proposal

PP 2022-3770

Date: October 23

Consultation

Central Coast Council

Wyong Office: 2 Hely St / PO Box 20 Wyong NSW 2259 | **P** 1300 463 954 **Gosford Office:** 49 Mann St / PO Box 21 Gosford NSW 2250 | **P** 1300 463 954

E ask@centralcoast.nsw.gov.au l **W** www.centralcoast.nsw.gov.au l

ABN 73 149 644 003

Opening Hours 8.30am - 5.00

PP - 2022-3770

Backgr	ound & Context	4
Locality	, 5	
Strateg	ic Context	6
Part 1	Objectives or Intended Outcomes	7
Part 2	Explanation of Provisions	8
Zoning Mo	ethodology	8
Stage 1 - 2	Zone Translation	8
Stage 2 - E	Environmental Attribute Assessment	17
Stage 3 - I	and Fragmentation Analysis –	18
Amendme	nt to CCLEP 2022 CI 4.1E	18
Amendme	nt of CCLEP 2022 Clause 4.1F	19
Common	ownership Lots – IDO 122 Provisions	20
Table of A	mendments	21
Heritage F	Provisions	22
IDO 122 S	chedule 2 – Heritage Conservation	23
Planning l	ayers	23
DCP Amer	ndments	23
Part 3	Justification	23
Section A	- Need for the Planning Proposal	23
Section B	- Relationship to strategic planning framework	24
Section C -	- Environmental, Social and Economic Impact	43
Section D	- State and Commonwealth Interests	67
Part 5	Community Consultation	69
Previous C	Consultation: Submissions (CCLEP 2022 & Urban Edge Zone Review)	69
Part 6	Project Timeline	70
Suppor	ting Documentation	1
1 B. Centra	al Coast Regional Plan Assessment	3
1 C. Centra	al Coast Council Local Strategic Planning Statement (LSPS) Assessment	18
1 D Comn	nunity Strategic Plan Assessment	19

Background & Context

As a result of the State-wide Council Boundary Review process, in May 2016 the Wyong Shire Local Government Area (LGA) was amalgamated with the Gosford City LGA to become the new Central Coast Council. Excluding the Gosford City Centre (subject to *State Environmental Planning Policy (Precincts—Regional) 2021*), three instruments currently apply to land within the Central Coast LGA being the *Central Coast Local Environmental Plan 2022* (CCLEP 2022), *Interim Development Order 122 (IDO 122)* and *Gosford Planning Scheme Ordinance (GPSO)*. Land that remains subject to IDO 122 and GPSO are known as 'Deferred Lands' or 'Deferred Matters'.

On 23 November 2016, Council resolved to prepare a Planning Proposal to consolidate the provisions of Council's Environmental Planning Instruments into one Consolidated Local Environmental Plan (LEP) for the Central Coast. The GPSO and IDO 122 were originally gazetted in 1968 and 1979 respectively. The former Gosford City Council resolved to bring the IDO 122 and GPSO matters in line with the current Standard Instrument LEP within five years of the Gazettal of Gosford LEP 2014. This work was underway and scheduled at the time of the amalgamation of Gosford and Wyong Councils and as such this process was rolled into the LEP Consolidation process.

To develop the consolidated Central Coast LEP (CCLEP), Council undertook extensive consultation over a four-year period (between 2016 and 2020) with the community and stakeholders including agencies and Councillors. Over 750 public submissions were received during the public exhibition period with approximately 350 community members attending face-to-face engagement sessions. All community submissions and feedback were considered alongside Councillor and agency responses with appropriate amendments applied.

In response to issues identified regarding the Deferred Lands through the consultation process, the consolidation of these lands into CCLEP 2022 was deferred for further consideration Subsequently a separate land use assessment of has been undertaken and supports the current Planning Proposal. The assessment identifies the appropriate zone conversion based on the Standard Instrument format and the requirements set out in the NSW Department of Planning and Environment's (DPE's) *LEP Practice Note PN 09-002 – Environmental Protection Zones*.

The Deferred Lands study area consists of approximately 3,438 land parcels situated east of the M1 Motorway in the former Gosford LGA. being currently subject to IDO 122 and GPSO (see Figure 1 below). It is to be noted that this area does not include Council owned land. All Council land was assessed as part of Council's consolidated CCLEP process.

The overarching aim of this proposal is to integrate land identified as 'Deferred Lands' into the CCLEP 2022, in a manner consistent with the planning requirements set out in *LEP Practice Note PN 09-002 – Environmental Protection Zones*. This Practice Note provides guidance on environmental protection zones in the Standard Instrument and how they should be applied in the preparation of LEPs. Council has undertaken a Land Use Assessment of the Deferred Lands (having regard to PN 09-002) which will detail the methodology to be applied, including zoning translation and lot size recommendations.

The proposal was reported to Council on 27 April 2021 to initiate the Planning Proposal and request a Gateway Determination from DPE. The proposal was also referred to the Central Coast Local Planning Panel on 8 April 2021 with the following advice issued:

• There is a clear need and benefit to addressing deferred matters as a matter of priority, and given the disparate approaches and range of outdated planning controls that apply;

• The review of environmental land should be derived from considered and consistent principles (as intended to be done). This may also benefit a wider review at a later stage for the remaining LGA, given previous disparate approaches by Wyong and Gosford planning instruments.

This Planning Proposal has been prepared in accordance with the DPE's document 'Local Environmental Plan Making Guideline (August 2023)'. Council received a Gateway Determination from DPE to proceed with the Planning Proposal on 27 October 2022. Council has addressed the matters raised in the Gateway Determination and now seeks input from the community through public exhibition of the Planning Proposal.

The proposal is a conversion exercise which aims to convert existing zoning provisions into the Standard Instrument format, and forms part of a staged program to review environmental lands across the LGA.

Locality

The majority of the 'Deferred Lands' are lands zoned for environmental and scenic protection purposes in the south-eastern part of the Central Coast LGA. The land is surrounded by National Parks lands and land identified as being a part of Council's Coastal Open Space System (COSS), which is comprised of a network of reserves supporting native vegetation that are managed by Central Coast Council. Figure 1 below shows the location of the Deferred Lands.

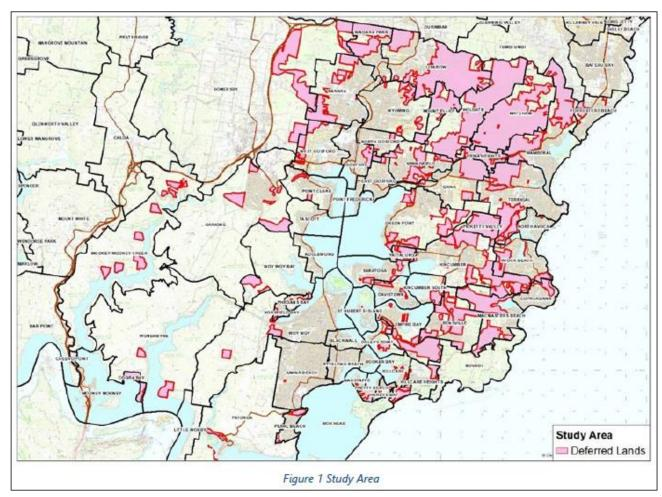
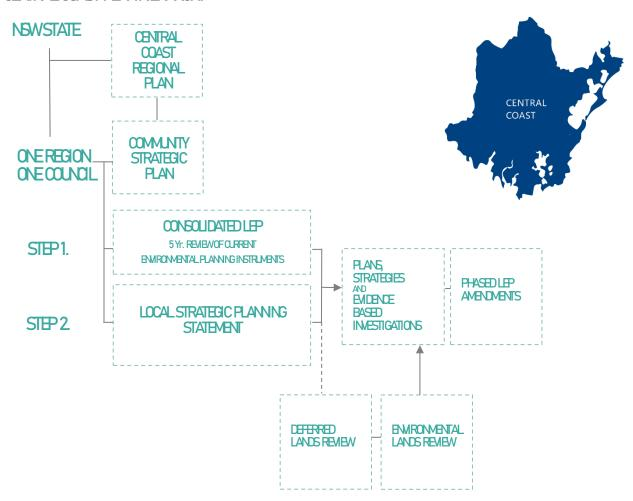


Figure 1 Contextual Locality Plan

Strategic Context

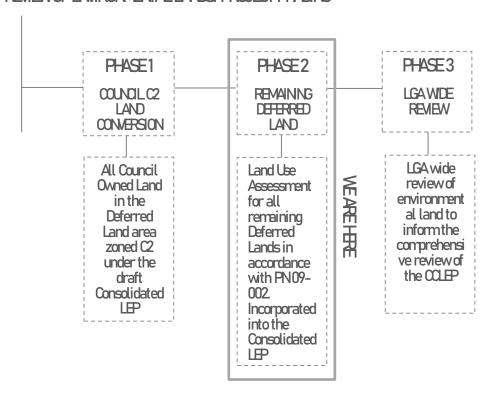
The proposal has linkages and connections with state government priorities, regional and local strategies and plans. Primarily, these relate to the overarching planning vision for the Central Coast set out in the *Central Coast Regional Plan 2041*, and the community vision for the Central Coast, being the *Central Coast Community Strategic Plan 2018-2028*. The relationship between these plans and the review of Deferred Matters land is provided in the figure below.

CENTRAL COAST PLAN HERARCHY



Following the completion of the Deferred Lands review, Council will review environmental lands for the entire LGA as one of the future stages of the Comprehensive Review of the CCLEP. The Environmental Lands Review will consider the best means of applying a consistent environmental framework across the LGA. The framework and methodology developed and implemented as part of the Deferred Lands review will inform the broader review of environmental lands, which is identified in Council's future works program. The timing of the Environmental Lands Review is yet to be finalised and will be prioritised amongst other stages of the Comprehensive LEP Review including residential, employment and agricultural lands.

REMEMOF EMPRONMENTAL LANDS: PROJECT PHASING



Part 1 Objectives or Intended Outcomes

The objective of this planning proposal is to implement the review of environmental lands for the LGA known as 'Deferred Lands'. A recommendation to seek a Gateway Determination for the proposal was adopted by Council at its Ordinary Meeting of 27 April 2021.

The intended outcome of the proposal is to:

- Apply environmental protection zones to land identified as 'Deferred Lands' in accordance with LEP Practice Note PN 09-002 – Environmental Protection Zones and as recommended in the Central Coast Deferred Lands Land Use Assessment.
- To amend land use permissibility to align land uses with the Standard Instrument zones. In particular, the permissible land uses provided in the C2 Environmental Conservation Zone, the C3 Environmental Management Zone, and C4 Environmental Living Zone.
- Apply minimum lot sizes to land identified as 'Deferred Lands' generally consistent with the minimum lot sizes applied under CCLEP 2022.
- Amend the Land Application Map to include the 'Deferred Lands' in the Central Coast Local Environmental Plan.
- Retire the bonus lot provision clause under IDO 122 (proposals to be considered under CCLEP 2022 clause 4.1E only)

- Repeal and replace CCLEP 2022 Clause 4.1F 'Exception to minimum lot size for subdivision of land that
 includes deferred matter'. It is intended to retain this clause in a modified format to permit excision of
 undersized lots where required to facilitate a conservation or similar purpose.
- Amend clause 4.1E(3)(b) to require resulting lots to have a 1ha lot size
- To make minor amendments to the Central Coast Development Control Plan to remove any references to Deferred Matters Zones.

Detailed lot descriptions and LEP mapping for the Deferred Lands has been developed and has been provided to the DPE in a digital geodatabase and are provided for public inspection in digital format for consideration with this Planning Proposal.

Part 2 Explanation of Provisions

Zoning Methodology

The intent of the planning proposal is to translate the existing planning controls under IDO 122 and GPSO into the Standard Instrument format. The methodology for reviewing the Deferred Lands was undertaken considering <u>DPE LEP Practice Note PN 09-002 – Environmental Protection Zones</u> and in three stages as follows:

1. Zone Translation

Each stage under the zoning methodology was necessary to determine the most appropriate equivalent standard instrument zone. An initial 'equivalency test' was undertaken which compared the current zone objectives and permissible uses against the mandated zones in the standard instrument.

2. Environmental Attribute Assessment

Following stage 1 above, an environmental attribute assessment (EAA) was undertaken to assess whether the environmental attributes of the site are aligned with the equivalent zones identified in the stage 1 zone translation. For example, the EAA informed the application of 'split zonings' where land of higher ecological value is zoned C2 Environmental Conservation.

3. Land Fragmentation Analysis

An analysis of proposed C3 – Environmental Management and C4 – Environmental Living zones based on site constraints and hazards, existing zoning and lot size, native vegetation, and servicing arrangements with the intention of maintaining existing character and controls.

Stage 1 - Zone Translation

A translation of the existing zone to the 'equivalent' Standard Instrument zone was carried out as an initial step. The table below summarises the proposed zone translations:

Table 1: Summary of Zone Translations

Instrument	Existing Zone	Proposed Zone	Number of Parcels
GPSO	2(a)	R2	1 (partial)

IDO 122	5	C2, C3	3
GPSO	5(a)	C2, C3	2 (1 partial)
GPSO	5(e)	C2, C3	1 (partial)
GPSO	6(a)	C2, C3	34 (1 partial)
IDO 122	6(a)	C2, C3	1
GPSO	6(b)	C2, C3	5
IDO 122	6(b)	C2, C3	2 (1 partial)
GPSO	6(d) Regional OS	C2	7
IDO 122	6(d) Regional OS	C2	2
IDO 122	7(a)	C2, C3	1,233
	Part 7(a), part 7(b)		2
	Part 7(a), part 7(c2)		89
IDO 122	7(b)	C2, C3	2
IDO 122	7(c2)	C4	2,061
IDO 122	7(e) Coastal Land	C2	3
	Acquisition		

Note: LEP Practice Note PN 10-001 'Zoning for Infrastructure in LEPs identifies several types of infrastructure – including roads, that are permissible in all LEP zones, irrespective of the LEP zoning. The practice note requires roads to be zoned in accordance with the adjoining land, this has resulted in some roads to be zoned to a residential zone under this Planning Proposal to align with adjoining zones already subject to CCLEP 2022

The zoning framework including the zone objectives and land use permissibility for environmental zones were established with the making of CCLEP 2022 and based on guidance provided by the DPE for the conversion of existing zonings into the Standard Instrument format. This Planning Proposal seeks to translate the IDO 122 and GPSO zones into the current zoning framework. The zone translation has considered the similarities between the zone objectives and land use table in the current instruments (IDO 122 and GPSO), and the zone objectives and land use table in CCLEP 2022 and determined a 'best match' or 'equivalent' zone. Potential for land use conflict was also a part of this assessment; a summary of each zone translation is provided below.

Out of a total of 3,438 land parcels, the majority of lots (98%) are comprised of former 7(a) (1,225 lots), 7(c2) (2,056 lots), or are split zoned 7(a)/7(c2) (89 lots).

Translation 1: IDO 122 Zone 7(a) Conservation and Scenic Protection (Conservation) to C2 Environmental Conservation & C3 Environmental Management

Zone Objectives

Zone C2 Environmental Conservation is proposed to be applied to land with high ecological, scientific, cultural or aesthetic values, which is consistent with the zone objectives under IDO 122, CCLEP 2022, and PN 09-002.

PN 09-002 requires that C2 Zoned land should be applied to lands with very high conservation value and that the zone objectives 'focus on protecting land with high conservation value and preventing development that could destroy, damage or otherwise have an adverse effect on that value'.

The objectives of the 7(a) Conservation and Scenic Protection (Conservation) zone under IDO 122 are to:

- Conserve and rehabilitate areas of high environmental value, and high visual and scenic amenity in the natural landscape
- Retain suitable habitats for flora and fauna
- Prohibit development on or within proximity to significant ecosystems, including rainforests and estuarine wetlands

- Retention of ridgelines in their natural state
- Minimise or prohibit development in areas that are unsuitable due to soil erosion, land slip, slope instability, coastal erosion or bushfire hazard.

The objectives of the C2 Environmental Conservation Zone are to:

- Protect, manage, and restore areas of high ecological, scientific, cultural, or aesthetic values.
- Prevent development that could destroy, damage or otherwise have an adverse effect on those values.

The objectives of the C3 Environmental Management Zone are:

- To protect, manage and restore areas with special ecological, scientific, cultural or aesthetic values.
- To provide for a limited range of development that does not have an adverse effect on those values.
- To provide a buffer to land of high ecological value or land that has environmental constraints or hazards.

The objectives of 7(a) Conservation and both the C2 Environmental Conservation and C3 Environmental Management zones demonstrate alignment. Generally, the 7(a) zone has been converted to C2 where the land has also met certain criteria under the environmental attribute assessment and PN 09-002. Remaining 7(a) land where these criteria are not met is proposed to be zoned C3 Environmental Management. The 7(a), C2 and C3 zones all generally have a minimum lot size of 40Ha (i.e. little or no additional subdivision potential).

Land Use Permissibility - 7(a) to C2/C3

Land use permissibility within the land use tables for the current 7(a) zone and proposed equivalent C2 zone has some variation. It should also be noted that the definitions of land uses within the historic instruments at times differ from the Standard Instrument definitions.

The rationale for prohibiting some land uses within the consolidated CCLEP was that in accordance with PN 09 -002, the C2 zone should apply to land of the highest environmental value to avoid impacts from development on that land. The conversion of existing zones from the IDO and GPSO instruments into CCLEP 2022, is consistent with this approach.

A summary of changes to permissibility based on the translation into the CCLEP 2022 is provided below:

IDO 122 Zone 7(a) Conservation and Scenic Protection (Conservation)

Total Area: 3,721ha.

Lots affected: 1,324 (including 91 partial).

Proposed Zone & Lot Size - Zone C2 Environmental Conservation	
Permissible to become prohibited Prohibited to become permissible	
 Extensive agriculture, including production of crops and cattle grazing, dams Dwelling houses, subdivision, home occupations, and bed and breakfast accommodation. 	 Eco-tourist facilities, Environmental facilities and research stations.
Existing Minimum Lot Size	Proposed Minimum Lot Size

40ha	40ha	
40114	1 40110	

Proposed Zone- Zone C3 Environmental Management	
Permissible to become prohibited	Prohibited to become permissible
Nil.	Pond-based aquaculture,
	Tank-based aquaculture,
	Horticulture,
	Animal boarding or training establishments,
	Roadside stalls,
	Community facilities,
	Emergency services facilities,
	Eco-tourist facilities,
	Environmental facility and research stations,
	Farm buildings,
	 Dual occupancies (attached and detached),
	and secondary dwellings,
	 Home based childcare, home businesses,
	and home industries, associated signage,
	 Information and education facilities,
	Farm stay accommodation
	Veterinary hospitals.
Existing Minimum Lot Size	Proposed Minimum Lot Size
40ha	40ha

Conflict Management

There are 60 land parcels with a total area of 244ha currently zoned 7(a) Conservation and recommended to be completely within Zone C2. The vast majority of these land parcels have a restriction on use as a part of previous subdivision of adjoining 7(c2) zoned land. Given the restriction on land use permissibility, this restriction on land title will be reinforced with the C2 zoning under CCLEP 2022. Other lots are totally constrained with entire lots meeting the criteria set for the C2 zone (see – Environmental Attribute Assessment (EAA) – C2 Environmental Conservation for this criteria Zone) - development of this land would not be possible.

This Planning Proposal does not impact upon existing C2 zoned land under CCLEP 2022 currently identified under the Dwelling Opportunity Map and subject to CCLEP CI. 7.21. This map and provisions will not apply to C2 zoned land identified under this Planning Proposal.

In many cases, 7(a) zoned land parcels will contain areas of Zone C3 Environmental Management in conjunction with Zone C2 Environmental Conservation. A broader range of uses are permissible with consent where land is to be converted to the C3 Environmental Management Zone. While the C3 zone permits dual occupancy development, land fragmentation and land use conflict will be prevented through retention of the 40ha minimum lot size and restrictions on development impacts though Council's Development Control Plan. These provisions are already in place under Central Coast LEP 2022 for the majority of the LGA. Accordingly, there is no significant conflict anticipated to arise from the proposed change in permissible uses.

This is consistent with PN 09-002 which advises Council's to carefully choose uses that protect the high conservation value of the land and avoid adverse effects in relation to natural hazards.

Translation 2: IDO Zone 7(c2) Conservation and Scenic Protection (Rural Small Holdings) to C4 Environmental Living

The objectives of the 7(c2) Conservation and Scenic Protection (Rural Small Holdings) are to:

- Provide a buffer or transition zone between conservation areas and urban areas; and
- Enable development for the purposes of rural-residential holdings to be carried out on land which is suitable for those purposes, and which is unlikely:
 - o to adversely affect the aesthetic and scenic value of the land and its setting; or
 - o to create a demand for the uneconomic provision of services; and
- To allow for non-residential uses where those uses are:
 - compatible with rural-residential development and unlikely to create an unreasonable demand for public services or substantially reduce existing levels of service;
 - o unlikely to adversely affect the aesthetic and scenic value of the land and its setting; and
 - o unlikely to interfere unreasonably with the amenity of adjoining properties.

The objectives of the C4 Environmental Living Zone are to:

- Provide for low-impact residential development in areas with special ecological, scientific or aesthetic values
- Ensure that residential development does not have an adverse effect on those values
- Allow additional land uses that will not have an adverse impact on those values.

The objectives of the 7(c2) zone and C4 zone demonstrate strong alignment. Land use permissibility within the current and proposed equivalent zone has some variation. The table below outlines the uses that are no longer permitted under the equivalent C4 Environmental Living Zone and uses that were prohibited that are now permissible. Both zones are subject to a 2Ha minimum lot size.

IDO Zone 7(c2) Conservation and Scenic Protection (Scenic Protection - Rural Small Holdings) to C4 Environmental Living

Total Area: 2,222ha.

Lots affected: 2,150 (including 89 partial).

Proposed Zone - Zone C4		
Permissible to become prohibited	Prohibited to become permissible	
Extensive agriculture	Bee-keeping	
Plant nurseries	Community facilities	
Places of public worship	Dual occupancies (detached)	
	Eco-tourist facilities	
	Emergency service facilities	
	Environmental protection works	
	Environmental facilities	
	Farm buildings	
	Flood mitigation works	
	Group homes	
	Home-based childcare	
	Home businesses	
	 Home occupations (sex services) 	
	 Information and education facilities 	

	 Oyster aquaculture Pond based aquaculture Research stations Respite day care centres Roads Roadside stalls Secondary dwellings Sewage reticulation systems Signage Tank-based aquaculture Water recycling facilities Water supply systems
Existing Minimum Lot Size	Proposed Minimum Lot Size
2ha, or 1ha subject to clause 18 of IDO 122	2ha or 1 ha through Cl 4.1E of CCLEP 2022

Conflict Management

Zone 7(c2) is called Conservation and Scenic Protection (Scenic Protection - Rural Small Holdings). It is considered that the prohibition of extensive agriculture, plant nurseries, and places of public worship is consistent with the intent of the zone, and that many of these uses operate under existing use rights.

There is no significant conflict anticipated to rise from the proposed change in permissible uses. Existing lawful land uses will be preserved through the existing use rights provisions of the *Environmental Planning and Assessment Act 1979* (EP&A Act 1979). Further discussion is provided in Section B and Section C of this planning proposal.

Translation 3: IDO Zone 7(b) Conservation and Scenic Protection (Scenic Protection) to C2 Environmental Conservation and C3 Environmental Management

Total Area: 56.53ha.

Lots affected: 4 (including 2 partial).

Proposed Zone - part Zone C2 Environmental Conservation and C3		
Permissible to become prohibited	Prohibited to become permissible	
Turf farming,	Pond based and tank-based aquaculture,	
 Camping grounds and caravan parks, 	Horticulture,	
Cemeteries,	Community facilities,	
Centre based child-care centres,	Eco-tourist facilities,	
Restaurants or cafes,	Emergency service facilities,	
Pubs and small bars,	Environmental facilities,	
Plant nurseries,	Farm buildings,	
 Educational establishments and schools, 	Home based child-care,	
Extractive industries,	Home businesses,	
Open cut mining,	Detached dual occupancies and secondary	
Places of public worship,	dwellings,	
Recreation facilities – indoor, outdoor and	Building and business identification signs.	
major,		
Registered clubs,		
Hotel or motel accommodation.		
Existing Minimum Lot Size	Proposed Minimum Lot Size	
20ha	40ha	

Conflict Management

Zone 7(b) only applies to four parcels of Crown land in Somersby and adjoins State Forest. It is heavily vegetated, steeply sloping land. There is no significant conflict anticipated to arise from the proposed change in permissible uses.

Translation 5: IDO Zone 7 (e) - Coastal Land Acquisition to C2 Environmental Conservation

Total Area: 21.25ha.

Lots affected: 2.

Proposed Zone - Zone C2 Environmental Conservation		
Notes:		
Permissible to become prohibited Prohibited to become permissible		
Extensive agriculture,	Eco-tourist facilities,	
Dwelling houses and home occupations,	Environmental facilities and research	
Bed and breakfast accommodation.	stations.	
Existing Minimum Lot Size	Proposed Minimum Lot Size	
Not specified	40ha	

Conflict Management

IDO Zone 7 (e) - Coastal Land Acquisition applies to Crown Land at Copacabana headland. There is no significant conflict anticipated to rise from the proposed change in permissible uses.

Translation 6: GPSO Zone 2(a) Residential to R2 Low Density Residential

Total Area: 5.44ha. Lots affected: 1 (partial)

Proposed Zone - Zone R2 Low Density Residential		
Permissible to become prohibited	Prohibited to become permissible	
Extensive agriculture,	Health consulting rooms,	
Hospitals,	Home businesses,	
• Multi-dwelling housing (described as cluster	Group homes,	
development under GPSO).	Senior's housing,	
	Shop top housing.	
Existing Minimum Lot Size	Proposed Minimum Lot Size	
550m ²	550m ²	
(Up to 10% between 450m ² and 550m ²)		

Conflict Management

The translation of GPSO Zone 2(a) to Zone R2 was implemented over extensive land areas when Gosford LEP 2014 was made. There are no significant issues associated with this translation. This applies to one existing lot only.

Translation 7: GPSO & IDO 122 Zones 5(a) Special Uses and 6(b) Open Space (Special Purposes to C2 Environmental Conservation and C3 Environmental Management

Total Area: 48.5ha. Lots affected: 12.

Proposed Zone - Zone C2 Environmental Conservation	
Permissible to become prohibited Prohibited to become permissible	
Nil.	Eco-tourist facilities,
	Environmental facilities.
Existing Minimum Lot Size	Proposed Minimum Lot Size
Not specified	40ha

Proposed Zone - Zone C3 Environmental Management			
Permissible to become prohibited	prohibited Prohibited to become permissible		
Nil.	 Oyster aquaculture, Pond-based aquaculture, Tank-based aquaculture, Horticulture, Animal boarding or training establishments, Roadside stalls, Eco-tourist facilities, Environmental facilities, Farm buildings, Home based childcare, home occupations, Dual occupancies (attached and detached), and secondary dwellings, Home businesses, and home industries, associated signage, Information and education facilities, Veterinary hospitals. 		
Existing Minimum Lot Size	Proposed Minimum Lot Size		
Not specified	40ha		

Conflict Management

This translation does not introduce any new restrictions on land use. These zones were generally applied to public/Crown land with permissible uses limited to specific public land uses. There is no significant conflict anticipated to rise from the proposed change in permissible uses.

Translation 8: GPSO Zone 5(e) Special Uses (Arterial Road - Proposed) to C2 Environmental Conservation and C3 Environmental Management

Total Area: 1.38ha. Lots affected; 1 (partial).

Proposed Zone - Zone C2 Environmental Conservation			
Permissible to become prohibited Prohibited to become permissible			
Nil.	Eco-tourist facilities,		
	Environmental facilities,		
	Recreation areas.		
Existing Minimum Lot Size	Proposed Minimum Lot Size		

Not specified	40ha	
I NOT Specified	1 40114	

Proposed Zone - Zone C3		
Permissible to become prohibited	Prohibited to become permissible	
Nil.	Oyster aquaculture,	
	Pond-based aquaculture,	
	Tank-based aquaculture,	
	Horticulture,	
	 Animal boarding or training establishments, 	
	Roadside stalls,	
	Eco-tourist facilities,	
	Environmental facilities,	
	Farm buildings,	
	 Home based childcare, home occupations, 	
	Dual occupancies (attached and detached),	
	and secondary dwellings,	
	 Home businesses, and home industries, 	
	associated signage,	
	 Information and education facilities, 	
	Recreation areas,	
	Veterinary hospitals.	
Existing Minimum Lot Size	Proposed Minimum Lot Size	
Not specified	40ha	

Conflict Management

This translation does not introduce any new restrictions on land use. These zones were generally applied to public/Crown land with permissible uses limited to specific public land uses. There is no significant conflict anticipated to rise from the proposed change in permissible uses.

Translation 9: GPSO Zone 6(a) Open Space (Recreation) and IDO 122 Zone 6(a) Open Space (Recreation) to C2 Environmental Conservation and C3 Environmental Management

Total Area: 259.67ha. Lots affected: 35.

Proposed Zone - Zone C2 Environmental Conservation			
Permissible to become prohibited Prohibited to become permissible			
Camping grounds and caravan parks,	Eco-tourist facilities,		
Restaurants and cafes,	Environmental facilities.		
Kiosks,			
Community facilities.			
Existing Minimum Lot Size	Proposed Minimum Lot Size		
Not specified	40ha		

Proposed Zone - Zone C3 Environmental Management			
Permissible to become prohibited Prohibited to become permissible			
Camping grounds,	Oyster aquaculture,		
Caravan parks,	Pond-based aquaculture,		
Restaurants and cafes,	Tank-based aquaculture,		
Kiosks.	Extensive agriculture,		

	 Horticulture, Animal boarding or training establishments, Farm buildings, Home based childcare, home occupations, Dwelling houses, Dual occupancies (attached and detached), and secondary dwellings, Home occupations, home businesses, and home industries, associated signage,
	 Bed and breakfast accommodation, Farm stay accommodation, Eco-tourist facilities, Roadside stalls, Emergency services facilities,
	 Information and education facilities, Environmental facilities, Veterinary hospitals.
Existing Minimum Lot Size	Proposed Minimum Lot Size
Not specified	40ha

Conflict Management

Zone 6(a) was applied to public open space. Caravan parks and camping grounds were considered to be appropriate permissible uses to allow accommodation for the travelling public as a community benefit. Similarly, the provision of restaurants, cafes and kiosks were considered to provide services to members of the public enjoying recreational activities in areas of public open space.

The proposed zones reflect the environmental values of the land, rather than land ownership. There is no significant conflict anticipated to rise from the proposed change in permissible land uses.

Stage 2 - Environmental Attribute Assessment

An environmental attribute assessment (EEA) was undertaken following the zone translation, having regard to LEP Practice Note PN 09-002 – Environmental Protection Zones based on the following methodology:

C2 Environmental Conservation

All land comprising:

- Endangered Ecological Communities
- Wetlands
- Rainforests
- Riparian Corridors
- High conservation coastal foreshores
- Coastal foreshores and land subject to coastal wetlands
- Steeply sloping escarpment land and land slip areas (33% or higher)

Existing 7(a) lots are proposed to be zoned C2 Environmental Conservation where the EEA has identified the land comprises the above attributes.

C3 Environmental Management

All 7(a) zoned land comprising (where such land does not qualify for C2 zoning):

- Areas of special ecological, scientific, cultural or aesthetic attributes, specifically, scenic protection areas under IDO 122
- Areas with contiguous native vegetation or forest cover
- Lands with environmental hazards (Acid Sulfate Soils Class 1 and 2, High hazard flood areas)

Generally, existing 7(a) and 7(b) land is proposed to be zoned C3 Environmental Management where the EEA has identified the land comprises the above attributes and does not include attributes associated with C2 Environmental Conservation land.

C4 Environmental Living

In respect to 7(c2) Zoned land, given the clear alignment between the 7(c2) and C4 zones, the C4 is to be applied except in the exceptional circumstances where land is identified as having high environmental value or the land is subject to environmental hazards. Where land does not qualify for C2 or C3 zoning, C4 land was considered under the land fragmentation analysis (see below),

Stage 3 - Land Fragmentation Analysis

Where the zone translation and environmental attribute assessment resulted in a recommended zone of C3, a further analysis of suitability of the C3 Zone was undertaken based on existing land parcel size, and the character of the locality.

The land fragmentation analysis incorporates the following components:

- (a) Lots with an area of less than 2ha, that are within a cluster or adjoining land recommended as Zone C4, unless:
 - (i) The cluster of lots are in the same ownership and may not have existing dwelling entitlements, or
 - (ii) Aerial imagery indicates substantial areas of the lots retain contiguous native vegetation or forest cover, or
 - (iii) The lots are identified as being susceptible to widespread flooding, or
 - (iv) Zone C3 is considered appropriate to provide a transition between areas recommended as Zone C2 and Zone C4.
- (b) A site by site analysis of all land was undertaken as a final step which has considered existing lot size. Generally, lot sizes 2ha or less that are clustered together or that adjoin other C4 land, and that did not trigger a C2 or C3 zoning during the zone translation and environmental attribute assessments are proposed to be converted to the C4 zone.

Note: The Zoning Methodology was applied at a 'given point in time' and that lawful works such as the commencement of a development consent could impact on the proposed zoning of land. Such instances will be considered following the public exhibition process.

Amendment to CCLEP 2022 CI 4.1E

IDO 122 contains planning provisions that traded additional subdivision potential in return for conservation or dedication of environmental land or cash contribution to be used for acquisition of COSS land – known as the

bonus lot clause or conservation incentive clause (see clause 18(4)(b) in IDO 122 below). The provision was an integral part of developing the former Gosford City Council's Coastal Open Space System.

Since the introduction of the clause under IDO 122 in 1979, changes have been made to Planning Legislation which require land dedication or monetary contribution to be sought through a Contribution Plan only, not through an LEP clause. Typically, Contribution Plans are based on a nexus approach whereby the amount of contribution correlates with the demand for infrastructure created by the development.

Previous advice to Council indicates that it is not possible to demonstrate a nexus between the subdivision development of land under the bonus clause provisions of IDO 122 and the associated land dedication or contribution required, and therefore a Contribution Plan is not an avenue for the continuation of the conservation incentive clause. Consequently, Council has continued to rely on the provisions of IDO 122, which pre-dated the changes brought in under section 94 (now section 7.11) of the *Environmental Planning and Assessment Act 1979*.

The provisions of Clause 18 (4)(b)(i) (land conservation or dedication) will be incorporated into clause 4.1E of CCLEP 2022, while Clause 18 (4)(b)(ii) (monetary contribution) will not be carried over due to there being no clear nexus for the collection of contributions, and the introduction of policy mechanisms under the *Biodiversity Conservation Act 2016* for the protection and management of environmental land.

This is consistent with Council's approach to incorporating the provisions of Clause 14 of *Wyong LEP 1991* (which operated in a similar manner to Clause 18 of IDO 122) into *Wyong LEP 2013(* and in turn into CCLEP 2022); with the clause allowing a variation to the minimum lot size, only in instances where conservation or dedication of environmental land can be achieved on site (i.e. not involving a contribution for the purchase of environmental conservation land).

Minor amendments to Clause 4.1E are proposed to revise the minimum lot size under Cl 4.1E(3)(b) permitting C4 Environmental Living lots to be subdivided down to 0.5 Ha to 1Ha. There has been no take up of this provision carried over from Wyong LEP 2013 and there may be significant environmental implications of adjusting the current provisions under IDO 122 (minimum lot size of 1 Ha) that have not undergone appropriate investigation at this time.

Amendment of CCLEP 2022 Clause 4.1F

Clause 4.1F of CCLEP 2022 addresses instances where a development application for subdivision currently overlaps land within CCLEP and the Deferred Matters land and an undersized (i.e. a lot that does not meet the minimum lot size for subdivision) 'residual lot' that is subject to development restrictions (i.e. dwellings prohibited) is proposed. A residual lot is generally maintained for conservation management purposes and as per Clause 4.1F (2) is restricted from further development.

Clause 4.1E (discussed above) and in particular Clause 4.1E(3)(c) requires one of the resulting lots contains all of the land in Zone C2 Environmental Conservation or Zone C3 Environmental Management that was in the original lot. This may not be an appropriate outcome as it may be more appropriate that the environmental lot be separated to allow for appropriate conservation measures to be put in place. This is currently provided for under Clause 4.1F but only relates to Deferred Matters land. Such a provision also removes doubt for the ability to subdivide land below the minimum lot size where it is considered there are beneficial environmental outcomes. This issue may also occur for other subdivision applications and not just those under Clause 4.1E.

It is proposed that this Clause be modified to remove reference to Deferred Matters (as this will be redundant) but to apply to land under CCLEP 2022. Final wording of such an LEP Clause will be developed through consultation with DPE and Parliamentary Counsel's Office following the public exhibition process and Council's subsequent consideration of the outcome of exhibition.

Common Ownership Lots - IDO 122 Provisions

Clause 22 of IDO 122 limits the erection of dwelling houses on lots within Zone 7(a). The clause requires a minimum lot size of 40ha, with some allowable exceptions relating to lots created prior to the introduction of subdivision restrictions on 18 February 1977. In summary such lots:

- Could be granted a dwelling house entitlement if the lot was not in the same ownership as any adjoining lots at that date, or
- Could be granted a dwelling house entitlement if all adjoining lots in the same ownership at that date
 were consolidated into one lot and individual lots could only be dealt with through a development
 application dealt with as Designated Development (i.e.- supported by an Environmental Impact
 Statement)
- Could not be subject to a development application if the lot was created as a residue environmental lot as part of a 'bonus lot' subdivision (see Common Ownership Lots – Approval of "Environmental Lots" below)

Common Ownership Lots - unconsolidated lots

As IDO 122 will no longer be in force there is a potential reduction in complexity for development applications to be lodged for a dwelling house on lots held in common ownership if located within a zone where the land use is permissible under CCLEP 2022. As summarised above, while Cl. 22(3) of IDO 122 requires the consolidation of lots, Cl. 22(4) provides for the development of the individual lots but requires a detailed environmental assessment.

Through the development of Gosford LEP 2014 it was considered that the provisions could be retired and an environmental assessment of any application was adequate where a dwelling house was permissible with consent. It is intended to retain this approach for the Deferred Matters land, that exhibit similar characteristics.

It is noted that similar provisions existed historically in the former Wyong Shire, in that case (Wyong Shire), a process was undertaken to restrict development of such land, where considered appropriate, through the use of a lot amalgamation map under the LEP. This map was carried over from Wyong LEP 2013 into Central Coast LEP 2022. The lot amalgamation map under CCLEP 2022 is restricted to land that is identified as potentially being subject to significant flooding.

To ensure parity across the Local Government Area, a review of the lands within the Deferred Matter area that are potentially subject to these common ownership provisions (vacant 7a zoned land where subdivision has not occurred since 1977) has been undertaken to ascertain if they would qualify for addition to the lot amalgamation map due to flooding concerns.

It has been identified that while some of these properties include creeklines, gullies etc., these lands are generally located on undulating or steep land and are not located on a floodplain or have substantial parts of the sites subject to flooding.

Common Ownership Lots - Approval of "Environmental Lots"

During the site by site assessment, it was noted that there is a history of Council approving the subdivision of land on the Zone 7(c2)/7(a) interface. These approved subdivisions created a "dwelling house" lot paired with an "environmental lot". The environmental lot was required to have a restriction on title prohibiting the erection of a dwelling house and is also required to remain in the same ownership as the dwelling house lot. As identified in the EAA above, it is proposed to apply the C2 Environmental Conservation zone to these lots to reflect their use and in addition, to reinforce the restriction to further development on these parcels.

Table of Amendments

LEP Provisions - IDO 122, CCLEP 2022 & Deferred Lands

The following table provides a summary of how clauses from IDO 122 have been translated into more recent planning instruments, and outlines the proposed amendments to relevant environmental provisions that are the subject of this Planning Proposal (see 'Deferred Lands' in the table below):

Land Application Provisions

Land to which plan applies – "Deferred Matter"			
Existing EPI	Consolidated EPI	Proposed Change	
IDO 122	CCLEP 2022	Deferred Lands	
Clause 18(A)(1)(b)	Clause 1.3 (1A)(a)	CCLEP Clause 1.3 (1A)(a)	
Notes that the residual lot may be comprised of "Deferred Matter" land as identified under clause 1.3 (1A) of GLEP 2014	Carried over from GLEP 2014 clause 1.3(1A)(a). States that draft CCLEP does not apply to land identified as "Deferred Matter"	To be removed from Central Coast LEP.	

Minimum Lot Size Provisions

Minimum Lot Size Provisions – Certain Split Zones 2ha to 1ha/0.5ha			
Existing EPI	Consolidated EPI	Proposed Change	
IDO 122	CCLEP 2022	Deferred Lands	
Clause 18(4)b	CCLEP Clause 4.1E	CCLEP Clause 4.1E	
Allows for the subdivision of land below the minimum lot size on land with zone 7(c2) with an area of less than 2ha but not less than 1ha where land is dedicated to Council for public reserve and agrees to pay a contribution toward the improvement of the reserve.	Carried over from WLEP 2013. Allows for the subdivision of land below the minimum lot size for lots within more than one zone specified. The specified zones are R5, C4, C2 and C3. An R5 residual lot must not be less than 1ha, a C4 lot must not be less than 0.5ha, and one of the resulting lots must contain all of the land in zone C2 or C3 that was in the	To be amended to increase the minimum lot size on C4 land from 0.5ha to 1ha and retained under Clause 4.1E. Clause 18(4)b Incorporated into existing CCLEP clause 4.1E. Cash contribution component cannot be carried over .	

	original lot and be of a minimum area calculated by the formula provided in clause 4.1C(3)(c)(ii).	
Clause 18(5) Provides controls relating to the number of allotments that can be created under clause 18(4)(b), and the contribution payable based on the land area and current zone.	N/A	IDO 122 clause 18(5) Current provisions are no longer enforceable. Provisions will not be carried over.

Minimum Lot Size Provisions – Land that includes deferred matter		
Existing EPI	Consolidated EPI	Proposed Change
IDO 122	CCLEP 2022	Deferred Lands
Clause 18A	CCLEP 2022 4.1F	CCLEP 2022 4.1F (draft clause)
Allows for the subdivision of land below the minimum lot size provided GLEP 2014 applies to the land and the residual lot is comprised entirely of land identified as deferred matter. Consent must not be granted for the erection of a dwelling on the residual lot.	Carried over from GLEP 2014 clause 4.1C. Allows for the subdivision of land below the minimum lot size for land identified as deferred matter. Consent must not be granted for the erection of a dwelling on the residual lot.	Clause will be amended to refer to the subdivision of land for the purposes of biodiversity conservation rather than for "Deferred Matters" land. This is further discussed under 'Amendment of CCLEP 2022 Clause 4.1F.'
(note: this is the 'reciprocal' clause of Clause 4.1F of CCLEP 2022 and		
applies to subdivision applications		
that cross the areas of Deferred Matters and GLEP 2014/CCLEP 2022)		

Heritage Provisions

Schedule 2 – Heritage Conservation		
Existing EPI	Consolidated EPI	Proposed Change
IDO 122	CCLEP 2022	Deferred Lands
38A – Heritage Conservation, Schedule 2 – Environmental Heritage Notes that the residual lot must be comprised of "Deferred	Schedule 5 – Environmental Heritage	IDO 122 Schedule 2 Heritage Items in IDO 122 Schedule 2 to be transferred to Schedule 5 of CCLEP 2022.
Matter" land under clause 1.3 (1A) of GLEP 2014		

IDO 122 Schedule 2 – Heritage Conservation

Clause 3(1) and 38A

A number of heritage listed items which were contained within Schedule 2 of IDO 122 will need to be transferred to Schedule 5 of CCLEP 2022. These items include the following:

- House, "Laythams", Lot 116, DP 805652, Erina Valley Road, Erina.
- House, Lot 1, DP 1032271, 59 Humphreys Road, Kincumber South.
- Mt Elliot House, Lot 7, DP 833975, Toomeys Road, Mount Elliot.
- Niagara Park Weir, behind No 130 Siletta Road, Niagara Park.

Further detail on the explanation of provisions, including proposed instrument changes, will be provided prior to public exhibition.

Planning Layers

Central Coast LEP 2022 is supported by mapping located under the NSW Planning Portal - Digital Environmental Planning Instruments (EPI) Viewer. The following layers of CCLEP 2022 are to be amended through the integration of the Deferred Matters Lands:

- Acid Sulfate Soils mapping as exhibited under draft CCLEP 2018 will be applied and reflects the current *Acid Sulfate Soil Risk Maps* held by DPE.
- Heritage integration of the heritage items located within the Deferred Matters area and as identified elsewhere in this report into the CCLEP 2022 Heritage Schedule.
- Land Zoning mapping of proposed land use zones, generally either C2,C3 or C4.
- Lot Size mapping of minimum lot size for subdivision consistent with what is applied under CCLEP 2022.
- Land Application relocated to indicate CCLEP 2022 now applies to the Deferred Matters lands.
- Height of Building applies to zones where a height of building map is in place under CCLEP 2022.

DCP Amendments

DCP Chapter 3.5 Tree and Vegetation Management will require minor amendments to remove reference to IDO 122. As such, following the completion of this Planning Proposal vegetation management in the current Deferred Matters areas will be assessed by Council under SEPP (Biodiversity and Conservation) 2021 instead of Part 5A of the Local Land Services Act 2013.

In addition, two site specific chapters that reference old zones 7(a)/7c2 will be updated to reflect new zones with no other changes proposed.

Part 3 Justification

Section A – Need for the Planning Proposal

Is the Planning Proposal a result of an endorsed LSPS, Strategic Study or report?

Following the public exhibition of Central Coast LEP. at the Ordinary Meeting of Council 14 December 2020, it was resolved that "an Environmental Lands Review and Planning Proposal to review the Deferred Matters under Gosford Local Environmental Plan 2014 (GLEP 2014) be commenced and that this project be given a high priority

on the Strategic Planning Unit's work program". At Council's meeting of 27 April 2021, it was resolved to prepare a Planning Proposal for Deferred Lands.

The Planning Proposal responds to legislative changes requiring councils to adopt the Standard Instrument format. The Standard Instrument provides three local environmental protection zones for consideration, (C2 Environmental Conservation, C3 Environmental Management and C4 Environmental Living), which were available for the translation of the nine environmental zones that existed under IDO 122 and GPSO.

At a time after Gosford City Council had prepared a draft Local Environmental Plan (Gosford LEP) to respond to these legislative changes based on the best information available at the time, the Department released PN 09-002 Environmental Protection Zones which provided guidance and direction on the use of the three available environmental zones under the Standard Instrument. At the time, the Department advised Council to proceed with the draft LEP with a future review to incorporate the requirements of the Direction; this proposal forms part of that review.

The Planning Proposal is supported by Council's Interim Local Strategic Planning Statement. Specifically, the following action under Environment Planning Priority 03 – 'Develop and implement a zoning framework to inform the application of environmental land use zones for all environmental land (Environmental Lands Review)'. This proposal forms part of a staged approach to implementing this action.

Is the planning proposal the best means of achieving the objectives or intended outcomes, or is there a better way?

A Planning Proposal is the most appropriate mechanism to integrate the deferred lands into the Central Coast Local Environmental Plan, as part of a staged approach to reviewing environmental lands across the LGA.

The planning proposal also seeks to address issues associated with bonus lot provisions provided under IDO 122, and a Planning Proposal is the best means of achieving this.

Section B – Relationship to strategic planning framework

Will the planning proposal give effect to the objectives and actions of the applicable regional or district plan or strategy (including any exhibited draft plans or strategies)?

Central Coast Regional Plan (2041)

An assessment of the proposal against the Central Coast Regional Plan (CCRP) 2041 has been undertaken as detailed within Attachment 1B. The following directions and actions in the Central Coast Regional Plan (CCRP) are relevant to the planning proposal:

Objective 6, Strategy 6.2, Strategy 6.3, Strategy 6.4, Strategy 6.6, Objective 7, Strategy 7.3, Strategy 7.6, Strategy 7.7.

LEP Practice Note PN 09-002 - Environmental Protection Zones

The proposal is guided by LEP Practice Note PN 09-002 – Environmental Protection Zones in terms of the application of environment protection zones across the Deferred Lands area, including the zoning considerations detailed in the practice note for C2, C3, and C4 environmental land (formerly E2, E3 and E4 environmental land).

Is the planning proposal consistent with a council LSPS that has been endorsed by the Planning Secretary or GSC, or another endorsed local strategy or strategic plan?

Community Strategic Plan

The proposal is consistent with the five themes of the Community Strategic Plan. An assessment of the proposal against the Community Strategic Plan is located under Section 01 Assessment and Endorsement attached to this proposal.

Local Strategic Planning Statement

The proposal is consistent with the LSPS action 'Develop and implement a zoning framework to inform the application of environmental land use zones for all environmental land'.

Central Coast Council Biodiversity Strategy 2020

The Central Coast Council Biodiversity Strategy identifies the following Land Use Planning principles:

- 1. Preserving local and regional biodiversity is highly valued at Central Coast Council and is properly considered in all functions of Council.
- 2. Ensuring the protection of areas of high environmental value from the impacts of development, including corridors, is a priority for Council.

The proposal is consistent with the principles of the Central Coast Council Biodiversity Strategy.

Is the planning proposal consistent with any other applicable State and regional studies or strategies?

Northern Councils E Zone Review

The *Northern Councils E Zone Review* is not applicable to the Central Coast Region, however as part of the Gateway Determination, DPE have requested that Council consider this review when preparing this Planning Proposal.

The Northern Councils E Zone Review Final Recommendations Report (Northern Review) aimed to provide greater certainty for landowners, councils and the community on how environmental zoning will be applied. A key objective of the Northern Review was to balance agricultural production and environmental protection.

The methodology adopted in the Northern Review required consideration of the primary use of the land. If the primary use was found to be environmental management or environmental conservation, then the Council weighed the ecological evidence to verify whether the area qualified for E2 and E3 zoning (now C2 and C3).

The Northern Review states "It is not considered necessary for councils to apply the primary use of land principle to land which already has an environmental protection zone as the land is currently identified for environmental conservation or management." This Planning Proposal is a 'conversion' exercise. It seeks to convert existing environmental zones to the most appropriate zone under the Standard Instrument Template. The methodology involved an initial translation zone exercise followed by an assessment of the environmental attributes of the site, similar to the Northern Review. Consideration of the "primary land use" is not considered necessary as the subject lands are already identified for environmental conservation or management.

Unlike the Northern Review, this Planning Proposal is simply a transition exercise. If in the future, it is proposed to amend the zones, further verification studies will be undertaken, consistent with the Northern

Review. To address the requirements of the Gateway Determination, Council has undertaken an assessment of agricultural uses and any impacts the zone conversion may have on those uses. There are no other applicable State and regional studies or strategies applicable to this Planning Proposal.

Is the planning proposal consistent with applicable State Environmental Planning Policies?

The proposal has been considered against the relevant State Environmental Planning Policies (SEPPs) The proposal is considered to be generally consistent with the applicable SEPPs.

SEPP	Applicable	Consistent		
State Environmental Planning Policy (Biodiversity and Conservation) 2021.				
Chapter 2 – Vegetation in Non-Rural Areas		Consistent with the provisions of this SEPP.		
	Y	The Proposal is consistent with the provisions of this SEPP. The proposal aims to protect the biodiversity and amenity of non-rural areas and is consistent with the planning requirements set out in <i>LEP Practice Note PN 09-002 – Environmental Protection Zones</i> . The planning proposal is focused toward consolidating current environmental controls into the standard instrument format, this will ensure that the most up to date environmental controls apply in relation to the deferred lands area. The proposal will not impact upon the biodiversity values of trees and other vegetation and will preserve the amenity of non-rural areas. The proposed changes will not affect the current requirements for tree and vegetation clearing, however it is noted that the proposal brings outdated land use zonings into alignment with this SEPP. Rezoning of the lands identified as "Deferred Matter" will result in the transfer of tree clearing applications and approvals from the Local Land Services Act 2013 to the Vegetation SEPP once the zones are converted to the standard instrument zones as recommended in this planning proposal.		
Chapter 3 – Koala habitat protection 2020	Y	Consistent with the provisions of this SEPP.		

SEPP	Applicable	Consistent
Chapter 4 – Koala Habitat Protection 2021	Y	Consistent with the provisions of this SEPP.
Chapter 5 – River Murray lands	N	Choose an item.
Chapter 6 – Water Catchment	Υ	Consistent with the provisions of this SEPP.
SEPP (Design and	l Place) 20	21 (DRAFT)
TBA	N	
State Environmental Planning Policy (Housing) 2021	
Chapter 2 – Affordable Housing	N	
Chapter 3 – Diverse Housing	N	
Part 1: Secondary Dwellings	N	
Part 2: Group Homes	N	
Part 3: Co-living Housing	N	
Part 4: Built-to-rent Housing	N	
Part 5: Seniors Housing	N	
Part 6: Short-term Rental Accommodation	N	
Part 7: Conversion of Certain Serviced Apartments	N	
Part 8: Manufactured Home Estates	Y	Consistent with the provisions of this SEPP.
Part 9: Caravan Parks	Υ	Consistent with the provisions of this SEPP.
State Environmental Planning Policy (Industry	and Emplo	oyment) 2021.
Chapter 3 – Advertising and Signage	N	
State Environmental Planning Policy (Planning	g Systems)	2021
Chapter 2 – State and Regional Development	N	
Chapter 3 – Aboriginal Land		Consistent with the provisions of this SEPP.
	Y	Three sites in the deferred lands are identified in the Darkinjung Delivery Plan. The planning proposal will not affect any other proposals to proceed through this SEPP.
State Environmental Planning Policy (Precinct	s—Regiona	al) 2021
Chapter 5 – Gosford City Centre	N	
State Environmental Planning Policy (Primary	Production	n) 2021.

SEPP	Applicable	Consistent
Chapter 2 - Primary Production and Rural Development		Consistent with the provisions of this SEPP.
	Y	The Deferred Lands area includes some small pockets of agricultural uses including orchards, horticultural uses, and animal husbandry, many of which currently operate under existing use rights. An assessment of land for agricultural production was undertaken which has concluded that the Planning Proposal will not have an impact on existing agricultural land uses. The assessment of land used for agricultural production includes an assessment of the adjoining land uses and the potential for land use conflicts resulting from the rezoning. It is considered that there will be no
		significant change in potential land use conflicts as a result of the planning proposal.
		The planning proposal does propose the prohibition of extensive agriculture and horticulture in the C4 Zone, however, this was assessed as having no impact on existing agricultural land uses and is consistent with the environmental objectives of the zone.
Chapter 3 - Central Coast Plateau Areas		Consistent with the provisions of this SEPP.
	Y	A small portion of the Deferred Lands falls within the Central Coast Plateau Areas. The planning proposal will ensure the environmental protection of this area.
		The planning proposal will not encourage rural residential development. Dwellings will not be permitted in the C2 Environmental Conservation Zone, and the minimum lot size for E3 Environmental Management zones is 40 hectares. The MLS will retain

SEPP	Applicable	Consistent
		environmental and amenity qualities and
		will prevent land fragmentation.
State Environmental Planning Policy (Resilien	ce and Haz	ards) 2021.
Chapter 2 - Coastal Management	Y	Consistent with the provisions of this SEPP. The Deferred Lands comprise a small number of fringe areas near local tributaries that are identified as coastal wetlands and are within an identified coastal management zone. The environmental attribute assessment and application of the C2 zone within coastal wetlands and littoral rainforests will ensure there is no increased development in these areas. The planning proposal will consolidate existing environmental controls under IDO 122 and GPSO into the standard instrument format; this is a conversion of current zones to the
		equivalent standard instrument zone. Further work on a region-wide environmental zoning framework will have regard to potential.
Chapter 3 – Hazardous and Offensive Development	N	
Chapter 4 - Remediation of Land	Y	Consistent with the provisions of this SEPP. The planning proposal is a translation LEP and does not propose any specific development or land use. However, some zone translations will result in a change to permissible land use and the impact of this has been considered. A total of 6 potentially contaminated sites are located within the Deferred Lands Study Area. The potential scope of contamination of each site has been considered and is generally concluded to be minor and limited in extent (refer to Section C – Environmental, Social and Economic Impact).

SEPP	Applicable	Consistent
		The proposed new zones to apply to the land are environmental zones that provide for minor, low key development opportunity and the extent to which the zones permit a change of use is incidental and unavoidable in the context of the proposed "like for like" translation of zones. The maintenance of the contaminated land register coupled with the provisions of <i>State Environmental Planning Policy (Resilience and Hazards) 2021</i> ensure that contaminated or potentially contaminated land will be further investigated before land use changes occur.
State Environmental Planning Policy (Resource	es and Ene	rgy) 2021.
Chapter 2 – Mining, Petroleum Production and Extractive Industries	Y	Consistent with the provisions of this SEPP. An assessment of mining, petroleum and extractive resource sites within the Deferred Lands indicates there is no significant impact on existing extractive industries as a result of the planning proposal. The Department of Primary Industries and the Department of Regional NSW – Mining, Exploration and Geoscience have raised no concerns with the Planning Proposal.
Chapter 3 – Extractive Industries in Sydney Area	Y	Consistent with the provisions of this SEPP.
State Environmental Planning Policy (Transpo	rt and Infra	astructure) 2021
Chapter 2 – Infrastructure	N	
Chapter 3 – Educational Establishments and Childcare Facilities	Y	Consistent with the provisions of this SEPP.

SEPP	Applicable	Consistent
		Home-based childcare facilities will become permissible on land proposed C3 Environmental Management and C4 Environmental Living.

Table 2: State Environmental Planning Policy Compliance

Is the planning proposal consistent with applicable Ministerial Directions (s.9.1 Directions)?

The proposal has been considered against the relevant Ministerial Section 9.1 Directions as summarised below. The full assessment of these Directions is contained within the supporting documentation of this proposal.

No.	Direction	Applicable	Consistent	Comment
Planı	ning Systems			
1.1	Implementation of Regional Plans	Υ	Υ	The planning proposal is consistent with the Central Coast Regional Plan.
1.2	Development of Aboriginal Land Council land	Υ	Υ	The planning proposal has considered the Darkinjung Development Delivery Plan.
1.3	Approval and Referral Requirements	Y	Y	The proposal does not seek to include additional approval or referral requirements.
1.4	Site Specific Provisions	N	N/A	The proposal does not seek to apply site- specific provisions.
Planı	ning Systems – Place-based			
1.5	Parramatta Road Corridor Urban Transformation Strategy	N	N/A	This Direction does not apply to the Central Coast Local Government Area.
1.6	Implementation of Northwest Priority Growth Area Land Use and Infrastructure Implementation Plan	N	N/A	This Direction does not apply to the Central Coast Local Government Area.
1.7	Implementation of Greater Parramatta Priority Growth Area Interim Land Use and Infrastructure Implementation Plan	N	N/A	This Direction does not apply to the Central Coast Local Government Area.
1.8	Implementation of Wilton Priority Growth Area Interim Land Use and	N	N/A	This Direction does not apply to the Central Coast Local Government Area.

No.	Direction	Applicable	Consistent	Comment
	Infrastructure Implementation Plan			
1.9	Implementation of Glenfield to Macarthur Urban Renewal Corridor	N	N/A	This Direction does not apply to the Central Coast Local Government Area.
1.10	Implementation of Western Sydney Aerotropolis Interim Land Use and Infrastructure Implementation Plan	N	N/A	This Direction does not apply to the Central Coast Local Government Area.
1.11	Implementation of Bayside West Precincts 2036 Plan	N	N/A	This Direction does not apply to the Central Coast Local Government Area.
1.12	Implementation of Planning Principles for the Cooks Cove Precinct	N	N/A	This Direction does not apply to the Central Coast Local Government Area.
1.13	Implementation of St Leonards and Crows Nest 2036 Plan	N	N/A	This Direction does not apply to the Central Coast Local Government Area.
1.14	Implementation of Greater Macarthur 2040	N	N/A	This Direction does not apply to the Central Coast Local Government Area.
1.15	Implementation of the Pyrmont Peninsula Place Strategy	N	N/A	This Direction does not apply to the Central Coast Local Government Area.
1.16	Northwest Rail Link Corridor Strategy	N	N/A	This Direction does not apply to the Central Coast Local Government Area.
1.17	Implementation of the Bays West Place Strategy	N	N/A	This Direction does not apply to the Central Coast Local Government Area.
Biodi	versity & Conservation			
				The planning proposal is inconsistent with this direction; however, the inconsistency is considered to be of minor significance.
3.1	Conservation Zones	Y	N	One parcel of land (Lot 4 DP 232333) which is a private road is proposed to be zoned from 7(a) Conservation to R2 Low Density Residential. This is consistent with the guidance provided in <i>LEP Practice Note PN</i>

No.	Direction	Applicable	Consistent	Comment
				10-001 'Zoning for Infrastructure in LEPs. PN 10-001 identifies several types of infrastructure – including roads, that are permissible in all LEP zones, irrespective of the LEP zoning. The practice note requires roads to be zoned in accordance with the adjoining land, and where there are multiple adjoining zones, the zone that provides the greatest flexibility to assist with land use planning.
				The proposal facilitates the protection and conservation of environmentally sensitive areas by consolidating current environmental controls into the standard instrument format, this will ensure that the most up to date environmental controls apply in relation to the deferred lands area. This will ensure a consistent environmental zoning framework under one consolidated Local Environmental Plan for the Central Coast. The proposal will not reduce the conservation standards that apply to the land and is consistent with the requirements set out in PN 09-002 – Environmental Protection Zones.
3.2	Heritage Conservation	Y	Y	The planning proposal will consolidate existing environmental controls under IDO 122 and GPSO into the standard instrument format; heritage items provided under IDO 122 will also be incorporated into the heritage schedule of CCLEP 2022.
3.3	Sydney Drinking Water Catchments	N	N/A	This Direction does not apply to the Central Coast Local Government Area.
3.4	Application of E2 and E3 Zones and Environmental Overlays in Far North Coast LEPs	N	N/A	This Direction does not apply to the Central Coast Local Government Area.
3.5	Recreational Vehicle Areas	Y	Y	The proposal does not seek land to be developed for the purpose of a recreation vehicle area.
Resil	ience & Hazards			

No.	Direction	Applicable	Consistent	Comment
4.1	Flooding			Some areas within the Deferred Lands are identified as flood prone land. Land subject to high hazard flooding is recommended to be zoned C3 Environmental Management in accordance with LEP Practice Note 09-002.
				The majority of land is located outside of high hazard and flood storage areas.
		Y	Y	The proposal will not result in a significant increase in development and/or dwelling density within the deferred lands. Proposed changes to land use permissibility as part of the Consolidated LEP, such as the introduction of dual occupancy development into some areas are considered to be of minor significance and would be subject to a merit assessment at the Development Application stage against the relevant provisions of CCLEP 2022 and CCDCP 2022. The planning proposal does not propose a change in zoning to a residential, business, industrial or special purpose zone. The proposal will not result in development in
				floodway areas, and as a conversion process, will not result in significant flooding impacts. The proposal does not permit residential accommodation in high hazard flood areas. The proposal is consistent with the NSW Flood Prone Land Policy, Flood Risk
				Management Manual 2023,
4.2	Coastal Management	Y	Y	The area includes Coastal Wetlands, Coastal Environment Areas and Coastal Use areas as defined in the Coastal Management Act 2016 and identified in State Environmental Planning Policy (Resilience and Hazards) 2021.
				There is no land subject to coastal hazards within the Deferred Lands area. Land within a coastal wetland area is proposed to be zoned C2 Environmental Conservation, and

No.	Direction	Applicable	Consistent	Comment
				dwellings are proposed to be prohibited in this zone.
				The proposal does not propose to amend any coastal maps, and is consistent with the Coastal Management Act 2016, NSW Coastal Management Manual and associated Toolkit, NSW Coastal Design Guidelines 2003 and the draft NSW Coastal Design Guidelines.
4.3	Planning for Bushfire Protection	Y	Y	The Deferred Lands area contains bushfire prone land. The proposal does not introduce controls that place inappropriate developments in hazardous areas and will prohibit dwellings in the C2 Environmental Conservation zone. The proposal does not prohibit Asset Protection Zones.
4.4	Remediation of Contaminated Lands	Y	Y	This Direction applies due to the land being known to have been utilised for some industries identified in Table 1 of the contaminated land planning guidelines. The planning proposal will consolidate existing environmental controls under IDO 122 and GPSO into the standard instrument format; this is a conversion of current zones to the equivalent standard instrument zone. Council is satisfied that the land is suitable in its contaminated state (or will be suitable, after remediation) for all the purposes for which land in the zone concerned is permitted to be used. The proposed new zones to apply to the land are environmental zones that provide for minor, low key development opportunity and the extent to which the zones permit a change of use is incidental and unavoidable in the context of the proposed "like for like" translation of zones.

No.	Direction	Applicable	Consistent	Comment
				Contamination issues associated with any change in land use would be considered as part of a development application.
4.5	Acid Sulfate Soils	Y	Y	The Planning Proposal is consistent with this Direction.
4.6	Mine Subsidence & Unstable Land	N	N/A	This Direction does not apply.
Trans	sport & Infrastructure			
5.1	Integrating Land Use & Transport	Y	Y	The proposal does not propose zones for urban purposes. The Proposal is consistent with this direction.
5.2	Reserving Land for Public Purposes	Y	Y	The planning proposal does not include land identified for acquisition for public purposes.
5.3	Development Near Regulated Airports and Defence Airfields	N	N/A	The site is not located in the vicinity of a licensed aerodrome.
5.4	Shooting Ranges	N	N/A	The proposal is not located in the vicinity of a shooting range.
Hous	sing			
6.1	Residential Zones	N	N/A	This direction does not apply.
6.2	Caravan Parks and Manufactured Home Estates	Y	N	The Proposal is inconsistent with this direction. The inconsistency with this direction is considered to be of minor significance. There are 3 caravan sites within the deferred lands area. These sites are able to rely on existing use rights. Any proposal to expand the current site can be considered on merit through the planning proposal process.
Indu	stry & Employment			
7.1	Business & Industrial Zones	N	N/A	This direction does not apply.

No.	Direction	Applicable	Consistent	Comment
7.2	Reduction in non-hosted short-term rental accommodation period	N	N/A	This direction does not apply to the Central Coast.
7.3	Commercial and Retail Development along the Pacific Highway, North Coast	N	N/A	This direction does not apply to the Central Coast.
Reso	urces & Energy			
8.1	Mining, Petroleum Production and Extractive Industries	Y	Y	An assessment of mining, petroleum and extractive resource sites within the deferred lands indicates there is no significant impact on existing extractive industries as a result of the Planning Proposal. The Department of Primary Industries and the Department of Regional NSW – Mining, Exploration and Geoscience have raised no concerns with the planning proposal.
Prim	ary Production			
9.1	Rural Zones	N	N/A	This Direction does not apply.
9.2	Rural Lands	Y	Y	This Ministerial Direction is not applicable to the Central Coast LGA but was cited in the Gateway Determination for consideration. The deferred lands area does include some small pockets of agricultural uses including orchards, horticultural uses, and animal husbandry, many of which currently operate under existing use rights. A review of agricultural lots was undertaken. Based on the assessment of land used for agriculture production, the planning proposal will not have an impact on existing agricultural land uses.
9.3	Oyster Aquaculture	N	N/A	This Direction does not apply.

No.	Direction	Applicable	Consistent	Comment
9.4	Farmland of State and Regional Significance on the NSW Far North Coast	N	N/A	This Direction does not apply.

Table 3: S9.1 Ministerial Direction Compliance

Ministerial Direction 3.1 Conservation Zones

This Direction prohibits a reduction in the conservation standards that apply to the land (including modifying any development standards). The Planning Proposal is inconsistent with this direction; however, the inconsistency is considered to be of minor significance.

One parcel of land (Lot 4 DP 232333) which is a private road is proposed to be zoned from 7(a) Conservation to R2 Low Density Residential. This is consistent with the guidance provided in *LEP Practice Note PN 10-001 'Zoning for Infrastructure in LEPs. PN 10-001* identifies several types of infrastructure – including roads, that are permissible in all LEP zones, irrespective of the LEP zoning. The practice note requires roads to be zoned in accordance with the adjoining land, and where there are multiple adjoining zones, the zone that provides the greatest flexibility to assist with land use planning.

Ministerial Direction 4.1 Flooding

This Direction applies to proposals that contain provisions which alter a zone or provision that affects flood prone land and prohibits the rezoning of land from a conservation zone to a residential zone on land within the flood planning area.

The Gateway Determination required confirmation that a small number of sites proposed R2 Low Density Residential were not located in the flood planning area. Council has reviewed the proposed R2 lots; one parcel of land (Lot 4 DP 232333) which is a private road is proposed to be zoned from 7(a) Conservation to R2 Low Density Residential. This lot is not located within the flood planning area.

The proposal has satisfied the gateway requirements and is considered to be consistent with this direction, and consistent with PN 09-002.

Ministerial Direction 4.3 Planning for Bushfire Protection

This Direction requires that planning proposals do not introduce controls that result in development being placed in hazardous areas, and that the proposal has regard for *Planning for Bushfire Protection 2019* (PBP 2019).

PBP 2019 requires a bush fire assessment (for site specific proposals) or strategic bushfire study (for proposals of a strategic nature) to be prepared as part of the consultation process with NSW Rural Fire Service (RFS). A bush fire assessment / strategic bushfire study has not been prepared as part of this proposal as the planning proposal does not relate to a specific site and is not considered to be strategic in nature. The proposal is a translation of existing zones into the mandated standard instrument zones which were introduced by the NSW Government. The PBP 2019 does not provide guidance to Council's regarding amending LEP's that aim to consolidate or translate existing provisions into an updated planning framework. RFS have provided comments to Council in support of the zoning provisions to be introduced to the deferred lands area. The inconsistency is therefore considered to be minor in nature.

Ministerial Direction 4.4 Remediation of Contaminated Land

The Planning Proposal is a translation LEP and does not propose any specific development or land use. However, some zone translations will result in a change to permissible land use and the impact of this has been considered in relation to this Direction in accordance with the requirements of the Gateway Determination.

The proposal does not apply to any land within a current Investigation Area under the *Contaminated Land Management Act 1997*.

Land Proposed for Sensitive Land Uses

The direction applies where it is proposed to carry out development on land for residential, educational, recreational or childcare purposes, or for the purposes of a hospital and:

- If there is no knowledge or incomplete knowledge of whether the land has been used for a contaminating purpose, and
- Use of the land for a contaminating purpose was lawful during the period of no knowledge or incomplete knowledge.

Proposed environmental zones permit, with consent, some residential, educational, recreational, childcare or hospital land uses. Table 4 provides the detail of this permissibility.

Table 4 Permissible Sensitive Land Uses in Proposed Zones

	Permitted uses					
Sensitive Land Uses	Zone C2 Environmental Conservation	Zone C3 Environmental Management	Zone C4 Environmental Living			
Residential	Nil	Dual occupancies; Dwelling houses	Dual occupancies; Dwelling houses			
Educational	Nil	Nil	Educational establishments			
Recreational	Recreation areas	Recreation areas	Recreation areas			
Childcare Purposes	Nil	Home-based childcare	Home-based childcare			

Appendix 1 of the Contaminated Land Planning Guidelines (CLPG) lists potentially contaminating activities, industries and the chemicals associated with those uses. The table below identifies those uses in the CLPG as being potentially contaminating and which are currently permissible in GPSO and IDO 122 (with or without consent).

Table 5 Permissibility of Contaminating Land Uses in Existing Zones

Appendix 1 Uses	Permissible without consent	Permissible with consent
Agricultural activities –	GPSO Zone 2(a).	IDO 122 Zone 7(a).
extensive agriculture		
Mining and extractive	Nil.	IDO 122 Zone 7(a).
industries		
Power stations and	Public utility undertakings	Utility installations in:
Railway yards	(excludes buildings) in all zones.	GPSO Zones 2(a), 5(a), 5(e), 6(a), 6(b),
		IDO 122 Zones 5, 6(a), 6(b), 7(b), 7(c2), 7(c3)
		and 7(e).

Table 6 below provides an assessment of the extent of incomplete knowledge of potential contaminating land uses, having regard to the permissibility of uses identified in Table 5 above.

Table 6 Assessment of Extent of Incomplete Knowledge

Appendix 1	Extent of Incomplete Knowledge			
Uses				
Agricultural	GPSO Zone 2(a):			
activities –	This zone only applies to part of Lot 8 DP802107. Aerial imagery shows the land as heavily			
extensive	vegetated and no evidence of past agricultural use.			
agriculture	Reasonably complete knowledge, and no significant risk of contamination.			
	IDO 122 Zone 7(a):			
	There are no sites identified in Council's Potentially Contaminated Land Register as being contaminated from past agricultural or horticultural use. It is considered that potential			
	contaminated from past agricultural and horticultural land uses are not well known or			
	documented. Where land in Zone 7(a) with a potentially contaminating use is proposed to be			
	zoned C3 (which permits dual occupancies, dwelling houses, recreation areas and home-			
	based childcare), these have been considered on a site-by-site bases and an assessment is			
	provided in Section C of this proposal.			
	IDO 122 Zone 7(c2)			
	Land which is currently zoned 7(c2) and is to be translated to C4 does not currently permit			
	extensive agriculture, mining and extractive industries. No former power stations or railway			
	yards were identified; there is reasonably complete knowledge that land within Zone 7(c2),			
	which is proposed to be zoned C4, has not been used for a contaminating land use.			
Mining and	Mining and extractive industries have a significant impact on the natural landscape. Any past			
extractive	use for mining or extractive industries will be readily visible on site. Consequently, if any uses			
industries	have not already been identified in the register of contaminated land or register of extractive			
	industries, site inspection will trigger investigation of any site the subject of a development			
	application if there appears to be any evidence of past use for these land uses.			
	Reasonably complete knowledge, and no significant risk of contamination.			
Power stations	It is extremely unlikely that there would be any site that contained a previous power station			
	that would be unknown.			
	Reasonably complete knowledge, and no significant risk of contamination.			
Railway yards	It is extremely unlikely that there would be any site that contained a previous railway yard			
	that would be unknown.			
	Reasonably complete knowledge, and no significant risk of contamination.			
Service	Not considered as these are not a permissible use in the 7(c2) zone. Two service stations are			
Stations	located within the 7(c2) zone however these are operating under APU and existing use rights			
	provisions.			

A total of 6 potentially contaminated sites are located within the Deferred Lands Study Area and these are discussed in Section C.

Ministerial Direction 5.2 Reserving land for Public Purpose

The objectives of this direction are to:

- (a) facilitate the provision of public services and facilities by reserving land for public purposes, and
- (b) facilitate the removal of reservations of land for public purposes where the land is no longer required for acquisition.

The direction also requires that a planning proposal must not alter existing zonings of land for public purposes without the approval of the relevant public authority and the Planning Secretary (or an officer of the Department nominated by the Secretary).

There are 3 existing (part) roads in the deferred lands to be rezoned from 7(a) Conservation and Scenic Protection (Conservation) to RE1 Public Recreation.

Existing Road, Springfield




Proposed RE1 Zone


WILLSTRITT)

Existing Zoning CCLEP 2022

Coomal Avenue, Davistown



Proposed RE1 Zone



Existing Zoning CCLEP 2022

Cullens Road, Kincumber



Proposed RE1 Zone



Existing Zoning CCLEP 2022

The proposed zoning to RE1 Public Recreation is consistent with the guidance provided in LEP Practice Note PN 10-001 'Zoning for Infrastructure in LEPs. PN 10-001 identifies several types of infrastructure – including roads, that are permissible in all LEP zones, irrespective of the LEP zoning. The practice note requires roads to be zoned in accordance with the adjoining land, and where there are multiple adjoining zones, the zone that provides the greatest flexibility to assist with land use planning.

The proposed zone will not inhibit the use or reservation of land for a public purpose. It is considered that approval requirements will be met under this direction through the approval and making of the Local Environmental Plan; the proposal is consistent with this direction.

Ministerial Direction 6.2 Caravan Parks and Manufactured Home Estates

There are three existing caravan parks within the Deferred Lands area. Translating the existing zones into CCLEP 2022 will result in caravan parks being prohibited in the zone, however this land use can continue under the existing use rights provisions of the EP&A Act 1979. The changes are also consistent with the conservation objectives of the C2, C3, and C4 zones.

The proposal is inconsistent with this direction however the inconsistency is considered to be of minor significance.

Ministerial Direction 8.1 Mining, Petroleum Production and Extractive Industries

All existing zones in the deferred lands prohibit extractive industries and mining except for IDO 122 Zone 7(b) Conservation and Scenic Protection (Scenic Protection).

This zone currently applies to 4 land parcels, with a total area of 56.53ha. It is proposed to rezone these parcels C2 and C3, which will prohibit extractive industries and mining.

State Environmental Planning Policy (Resources and Energy) 2021, Chapter 2 Mining, petroleum production and extractive industries, permits mining and extractive industries with consent on any land that permits agriculture. The following zones in IDO 122 currently permit agriculture and the proposed zones will prohibit agriculture:

- Zone 7(a) Conservation and Scenic Protection (Conservation),
- Zone 7(b) Conservation and Scenic Protection (Scenic Protection),
- Zone 7(c2) Conservation and Scenic Protection (Scenic Protection Rural Small Holdings),
- Zone 7 (e) Coastal Land Acquisition.

State Environmental Planning Policy (Resources and Energy) 2021: Chapter 3 identifies extractive industries in the Sydney area, and which are mapped in Sydney Regional Environmental Plan No.9 – Extractive Industry No.9 (SREP 9), which has been repealed but continues to apply to the sites described in SEPP (Resources and Energy) 2021.

An assessment of mining, petroleum and extractive resource sites indicates there is no significant impact on existing extractive industries as a result of the planning proposal. Further detail on relevant sites is provided in Section C.

The Direction requires consultation with relevant agencies where a planning proposal would have the effect of prohibiting mining, petroleum production or extractive industries, or where a planning proposal will restrict the potential development of State and regionally significant resource areas. The Department of Primary Industries and the Department of Regional NSW – Mining, Exploration and Geoscience have raised no concerns with the planning proposal.

The planning proposal is considered to be consistent with this direction.

Ministerial Direction 9.2 Rural Lands

This Ministerial Direction is not applicable to the Central Coast LGA. However, to address the requirements under the Gateway determination an assessment of land use conflicts has been undertaken to determine any significant impacts arising from changes to permissible land uses in the land use table. The assessment identified no significant land use conflicts that will result following the proposed changes to land use permissibility; further discussion is provided in Section C below.

There are no proposed changes to minimum lot sizes, and the planning proposal does not include State Significant Agricultural Land under *State Environmental Planning Policy (Primary Production) 2021*. The planning proposal is consistent with this direction.

Section C - Environmental, Social and Economic Impact

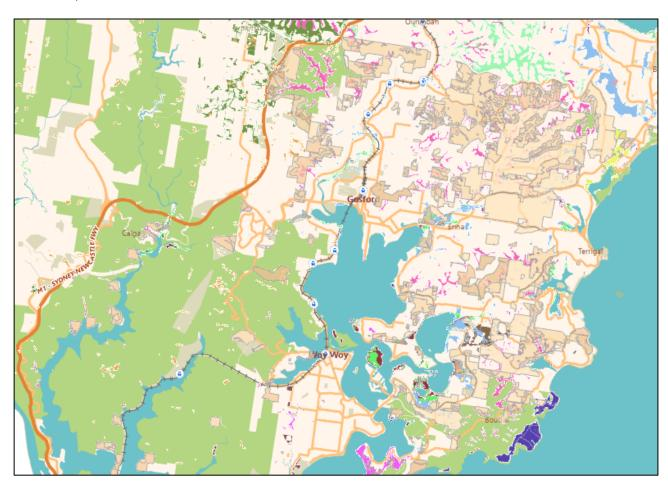
Is there any likelihood that critical habitat or threatened species, populations or ecological communities, or their habitats, will be adversely affected because of the proposal?

The proposed amendments are not expected to have an adverse impact on critical habitat or threatened species, populations or ecological communities, or their habitats; the planning proposal aims to prevent these impacts.

Are there any other likely environmental effects of the planning proposal and how are they proposed to be managed?

Ecology

The Planning Proposal will have no negative impacts on environmentally sensitive land. The proposal will convert existing environmental zonings under GPSO and IDO 122 to the equivalent zone under the standard instrument, and in accordance with *LEP Practice Note PN 09-002 – Environmental Protection Zones*.



Endangered Ecological Communities (Bell 2019 v1.5) – Deferred Lands

Bushfire

The Deferred Lands area is identified as bushfire prone land. Section 9.1 Ministerial Direction 4.3 Planning for Bushfire Protection applies to the proposal. *LEP Practice Note 09-002 – Environment Protection Zones* does not identify Bushfire Prone Land as a criterion for consideration when establishing environmental zones.

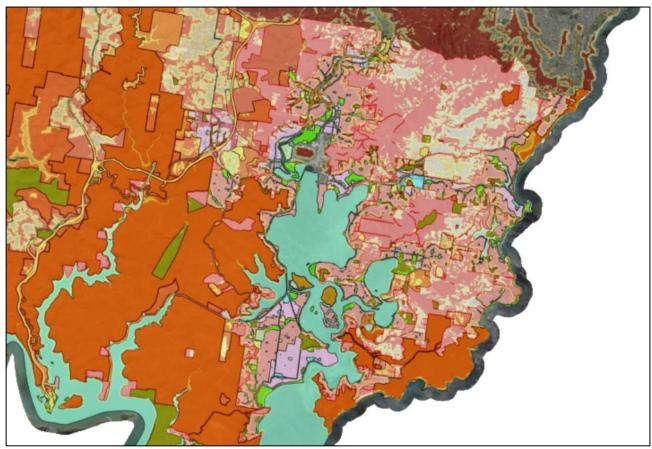
CCLEP 2022 retains Clause 5.11 Bushfire hazard reduction. This planning proposal will not result in changes to Clause 5.11. Additionally, the proposal will not include application of less restrictive zoning, as the scope of this Planning Proposal is limited to a zone conversion exercise only where existing zones are converted to an equivalent zone under the standard instrument, except where environmental constraints have warranted a more restrictive zoning or where legacy land use permissibility has been carried across from the former LEP's.

The Consolidated LEP includes dual occupancy development as a permitted use within the C3 Environmental Management zone; this is consistent with the permitted uses for the zone under CCLEP 2022 and ensures there is no loss of development potential as a result of the zone translation.

The proposal is consistent with s9.1 Direction 4.3 Planning for Bushfire Protection clause 2(b), as CCLEP 2022 currently permits dual occupancy development in the C3 Environmental Management zone and is therefore considered 'appropriate development'.

As part of the preparation of the CCLEP, including a review of deferred lands the Rural Fire Service provided comments to Council in support of the zoning provisions to be introduced to the deferred lands area, which permitted a number of uses in various zones not currently permitted in either Wyong or Gosford LEP zoning provisions.

Co-location requirements set out in the Central Coast Development Control Plan (CCDCP)- 2.2.12 Dual Occupancy in Rural and Environmental Living Zones aims to minimise the impacts of additional occupancies in rural and environmental living areas, by requiring an integration of the building form to achieve the appearance of a single dwelling, or to cluster buildings adjacent to the principal dwelling, reducing potential bushfire risk. The environmental zoning methodology adopted for this proposal will also generally apply a C3 Environmental Management zoning to cleared areas of land. In addition, this proposal seeks to remove dwelling houses as a permissible use from the C2 Environmental Conservation zone, reducing bushfire risk in some heavily vegetated areas.



Central Coast Bushfire Prone Land Map 2021 - Deferred Lands

Flooding and Drainage

Some areas within the deferred lands are identified as flood prone land. Land subject to high hazard flooding is recommended to be zoned C3 Environmental Management in accordance with LEP Practice Note 09-002.

The majority of land is located within the Probable Maximum Flood, and the Flood Planning Area as shown in the maps below.

The proposal will not result in a significant increase in development and/or dwelling density within the deferred lands. Proposed changes to land use permissibility as part of the Consolidated LEP, such as the introduction of dual occupancy development into some areas are considered to be of minor significance and would be subject to a merit assessment at the Development Application stage against the relevant provisions of CCLEP 2022 and CCDCP 2022.

Section 9.1 Ministerial Direction 4.1 Flooding does not permit the rezoning of land from a conservation or rural zone to a residential, business, industrial or special purpose zone. The planning proposal does not propose a change in zoning to a residential, business, industrial or special purpose zone. The proposal will not result in development in floodway areas, and as a conversion process, will not result in significant flooding impacts. The proposal does not permit residential accommodation in the high hazard flood precinct.

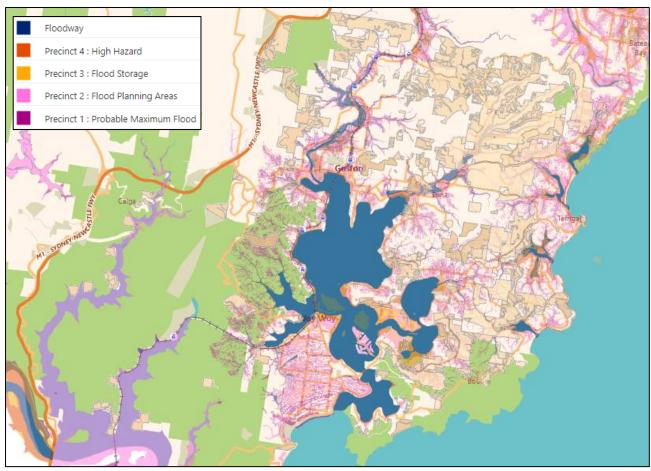


Figure 1: Flood Precincts 1 (PMF) 2 (FPA) 3 (Flood Storage) 4 (High Hazard) and Floodway Map – Deferred Lands

Agriculture

The deferred lands area does include some small pockets of agricultural uses including orchards, horticultural uses, and animal husbandry, many of which currently operate under existing use rights.

A review of agricultural lots was undertaken based on the spatial dataset from the *draft Rural Land Use Survey* 2018 by Edge Land Planning. A total of 38 land parcels were identified as "agricultural lots" within the Deferred Lands and are identified in the table below.

	Agricultural Activity	Address	Land Description	Proposed Zone	Existing Zone
1	Impact Nursery	9 Poole Close Empire Bay	Lot 6 DP261764	C4	7(c2)
2	Horse Boarding Establishment	26, 32, 36 Worthing Rd, 41, 81 and 101 Chetwynd Road Erina	Lots 124, 125 DP1976, Lots 1,2 3, 4 DP1252436	C4	7(c2)
3	The Egg Shed	431, 435, 437, 439 The Entrance Road Erina Heights	Lots 60, 61, 79, 80 DP1976	C4	7(c2)
4	Burbank Nursery	443 The Entrance Road Erina Heights	Lot 782 DP791708	C4	7(c2)
5	Horse Keeping	49, 57 Clyde Road Holgate	Lots 24, 25 DP1976	C3	7(a)
	Establishments	77,79 Clyde Road Holgate	Lots 22, 23 DP1977	C3	7(a)
		41 Clyde Road Holgate	Lot 26 DP1976	C4	7(c2)
		42 Clyde Road Holgate	Lot 14 DP1976	C4	7(c2)
		48 Clyde Road Holgate	Lot 2 DP850942	C4	7(c2)

		56 Clyde Road Holgate	Lot 1 DP 850942	C4	7(c2)
		45 Clyde Road Holgate	Lot 161 DP791688	C3	7(a)
		64 Clyde Road Holgate	Lot 162 DP791688	C3	7(a)
		74 Clyde Road Holgate	Lot 26 DP1976	C3	7(a)
6	Possible Grazing Site	7 Carlton Road Holgate	Lot 41 DP1142488	C4	7(c2)
7	Intensive Plant	168 Coachwood Road, 109, 125	Lots 1, 3 DP552098,	C4	7(c2)
	Agriculture	Matcham Road	Lot 22 DP5727		
8	Extensive	41, 47 Karwin Avenue	Lots 35, 36 DP1976	C3	7(a)
	Agriculture	Springfield			
9	Extensive	289 Scenic Highway Terrigal	Lot 12 DP1151329	C2 C3 C4	7(a)
	Agriculture				7(c2)
9	Extensive	323, 333 Scenic Highway Terrigal	Lots 1 DP508396, Lot	C4	7(c2)
	Agriculture		21 DP809396,		
10	Extensive	237, 247 Scenic Highway Terrigal	Lot 5 DP 706316, Lot	C2 C3	7(a)
	Agriculture		101 DP 571221		
11	Birdies Nest	249, 251 Terrigal Drive Terrigal	Lots 1, 2 DP 1138963	C4	7(c2)
	Nursery				
12	Intensive Plant	1/759, 759C The Entrance Road	Lot 15 DP1097150,	C4	7(c2)
	Agriculture	Wamberal	Lot 141 DP 1251780		
		·			

Table 7 – Agricultural lots in Deferred Lands

Impact Plant Nursery, 9 Poole Close Empire Bay

The site has an area of 0.59ha and contains a large dwelling house and the plant nursery. The existing zone is 7(c2), and proposed zone is C4. The existing zone permits nurseries, and the proposed zone prohibits nurseries. The activity will become an existing use.

Land to the north exists as Zone C3 under CCLEP 2022. The site is owned by Ausgrid and contains an electricity distribution facility.

Adjoining land on the other three sides is proposed to be zoned C4 and is an established large lot residential area. The immediately adjoining lot to the east is currently vacant but is in the same ownership as the nursery property. All other adjoining lots have existing dwelling houses and while the nursery will become a prohibited use, it will be able to continue operating as it is currently, with no new conflicting land uses able to encroach closer to the property than existing development.



Agricultural Lots
Impact Plant Nursery, 9 Poole Class Empire Bay
Ordered Loads
Continued Plant and Education Reserves
Continued Plant and Education Reserves
Continued Plant Add Management
Continued Plant Add Managemen

Figure 2 Impact Plant Nursery - Aerial Imagery

Figure 2a Proposed Zones

Horse Boarding Establishment, Worthing Road Erina

The establishment occupies six land parcels with a total site area of 11.35ha.

The existing zone is 7(c2), and proposed zone is C4. The use would be characterised as an animal boarding or training establishment, which is outside the "agriculture" group term. The existing zone permits horse establishments (as defined under IDO 122), and the proposed zone permits animal boarding or training establishments.

Adjoining land to the north-east is proposed to be zoned C4 and is an established large lot residential area. Land to south-east is developed as aged care self-care residential facility. Land on the south-west contains a commercial gym. Land to the west is existing Zone RE1 Public Recreation and Zone C2 Environmental Conservation under CCLEP 2022.

The proposed zone does not change permissibility of the use. The proposed adjoining zones do not create any potential for new conflicting land uses to encroach closer to the property than existing development.





Figure 3 Horse Boarding Worthing Road - Aerial Imagery

Figure 3a Proposed Zones

The Egg Shed & Burbank Nursery, 431-439, 443 The Entrance Road Erina Heights

The Egg Shed is an intensive "free range" chicken farm that is contained within four land parcels with a total area of 7.52ha. The use is characterised as "intensive agriculture" under the definitions contained in IDO 122 and "intensive animal establishment" under CCLEP 2022. The existing zone is 7(c2) and prohibits intensive agriculture. The proposed zone is C4 which also prohibits intensive animal establishments. The use will remain a prohibited use.

Burbank Nursery occupies a site that has an area of 0.84ha and contains a large dwelling behind the nursery. The existing zone is 7(c2), and proposed zone is C4. The existing zone permits nurseries, and the proposed zone prohibits nurseries. The activity will become a prohibited existing use.

Adjoining land on the other three sides is proposed to be zoned C4 and is an established large lot residential area. The immediately adjoining lot to the east is currently vacant but is in the same ownership as the nursery property. All other adjoining lots have existing dwelling houses and while the nursery will become a prohibited use, it will be able to continue operating as it is currently, with no new conflicting land uses able to encroach closer to the property than existing development.



Figure 4 Egg Shed and Burbank Nursery - Aerial Imagery

Figure 4a Proposed Zones

Horse Keeping Establishments, Clyde Road Holgate

The *draft Rural Land Use Survey 2022* identified two properties, 49 and 57 Clyde Road Holgate used for extensive agriculture. Investigation revealed that these two sites were part of a larger holding that included four adjoining lots that included 77 and 79 Clyde Road. The scale of the activities is considered to be ancillary to the individual large lot residential use of each site.

Nos 62 and 64 Clyde Road are currently zoned 7(a) and proposed to be zoned C4. Nos 74, 57, 77 and 79 Clyde Road are currently zoned 7(a) and are proposed to be zoned C3. Nos 42, 48 and 56 are currently zoned 7(c2) and proposed to be zoned C4. Animal boarding and training establishments are permissible in both C3 and C4 zones, however, the activity on each site is considered to be ancillary to the residential use. The rezoning will not restrict the use and does not give rise to any potential new conflicting land uses.



Figure 5 Horse Establishments, Clyde Road - Aerial Image



Figure 5a Proposed Zones

Grazing Site, 7 Carlton Road Holgate

This single parcel has an area of 2.1ha. The site is vacant with no current agricultural use; the site is currently zoned 7(c2) and proposed to be zoned C4.

Given the absence of evidence of any agricultural use of the land, it is assumed any past use has been abandoned. There is no impact as a result of the proposed rezoning.





Figure 6 Grazing Site, 7 Carlton Road Holgate - Aerial

Figure 6a - Proposed Zones

Intensive Plant Agriculture, Coachwood Road Matcham

Three adjoining parcels, being 168 Coachwood Road, 109 and 125 Matcham Road, are in a single ownership and have a total area of 8.51ha. Aerial imagery reveals an orchard on the western side of 168 Coachwood Road and extending across the southern boundary into 109 Matcham Road. On the southern side of 125 Matcham Road there is an area of cropping.

The agricultural use is likely to be characterised intensive agriculture under IDO 122 and as horticulture under CCLEP 2022.

The parcels are currently zoned 7(c2) and proposed to be zoned C4. Zone 7(c2) prohibits intensive agriculture and Zone C4 prohibits horticulture. The rezoning will not change the status of the development as a prohibited use relying on existing use rights.

Surrounding land is proposed to be rezoned from 7(c2) to C4. The land has been developed for large lot residential use, and the rezoning will not change the character of the locality or create any significant potential land use conflicts.



Figure 7 Intensive Plant Agriculture, Coachwood Road Matcham – Aerial

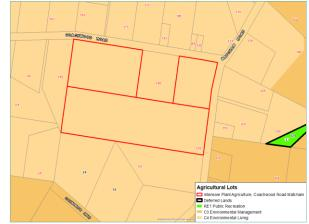


Figure 7a - Proposed Zones

Extensive Agriculture, 41-47 Karwin Avenue Springfield

These two adjoining parcels have a total area of 4.31ha. The site is vacant and aerial imagery does not reveal any significant agricultural activity on the site. The site is predominately cleared with a farm dam in the north-

east corner. The site appears capable for use for grazing but is currently unfenced across the Karwin Avenue frontage.

The parcels are currently zoned 7(a) and proposed to be zoned C3. Both zones permit extensive agriculture.

Surrounding land to the west, north and east is proposed to be rezoned from 7(a) to C3. Land to the south is zoned R2 under CCLEP 2022. The rezoning will not change the character of the locality or create any significant potential land use conflicts. Any development application for extensive agriculture would require a Land Use Conflict Risk assessment to assess impacts to adjoining residences.



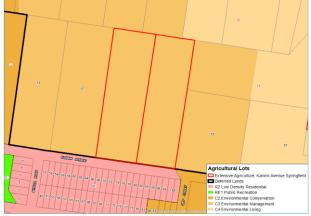


Figure 8 Extensive Agriculture, 41-47 Karwin Avenue Springfield - Aerial

Figure 8a - Proposed Zones

Extensive Agriculture, 289, 323-333 Scenic Highway Terrigal

These three parcels have a total area of 9.59ha. Nos 323 and 333 Scenic Highway are in the same ownership and 289 Scenic Highway has the same family name ownership. A farm dam/creek line is located at the rear of No. 333 and running to the northeast through No. 289. Cleared areas appear to have been recently harvested possibly for a hay making crop.

The parcels are currently zoned part 7(a), on the northern side of the dam/creek line, and the remainder is zoned 7(c2). The 7(a) area is proposed to be zoned C3, with some of the heavily vegetated areas proposed to be zoned C2. The 7(c2) zone is to be zoned C4. The 7(a) zone and C3 Zone permit extensive agriculture. The C2 zone prohibits extensive agriculture. The area of proposed C2 zone is not currently used for extensive agriculture and there is no impact on the agricultural use due to this change.

The 7(c2) zone permits extensive agriculture but the C4 zone prohibits the use. Existing use provisions will allow the use to continue.

Surrounding land to the west, south and north-east is proposed to be rezoned from 7(c2) to C4. Land to the east is proposed to be rezoned 7(a) to C3. Land to the southeast is zoned R2 under CCLEP 2022. The rezoning will not change the character of the locality or create any new potential land use conflicts.



Figure 9 Extensive Agriculture, 289, 323-333 Scenic Highway Terrigal - Aerial

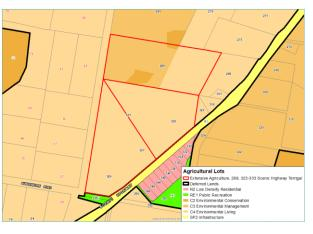


Figure 9 - Proposed Zones

Extensive Agriculture, 237-247 Scenic Highway Terrigal

These two parcels have a total area of 21.24ha and are in the same ownership.

The parcels are vacant and aerial imagery does not reveal any significant agricultural activity on the site. The site is predominately cleared with farm dams and areas of natural vegetation. The site appears capable for use for grazing but is currently unfenced across the site frontage and adjoining parcels to the north and south.

The parcels are currently zoned 7(a) and proposed to be zoned C3, with some of the native vegetation areas proposed to be zoned C2. The 7(a) zone and C3 Zone permit extensive agriculture. The C2 zone prohibits extensive agriculture. The area of proposed C2 zone is not suitable for extensive agriculture and the maturity of the vegetation indicates there was no previous use of these areas for agriculture.

Surrounding land to the north-east and south is proposed to be rezoned from 7(a) to C3. Land to the west is zoned RE1 under CCLEP 2022. The rezoning will not change the character of the locality or create any significant potential land use conflicts.



Figure 10 Extensive Agriculture, 237-247 Scenic Highway Terrigal - Aerial

Figure 10 - Proposed Zones

Birdies Nest Nursery, 249-251 Terrigal Drive Terrigal

Birdies Nest Nursery occupies two adjoining land parcels with a total site area of 2.02ha. There is a substantial area of irrigated plant growing areas and the site contains a large dwelling. The existing zone is 7(c2), and

proposed zone is C4. The existing zone permits nurseries, and the proposed zone prohibits nurseries. The activity will become a prohibited existing use.

Surrounding land to the north-east and south is proposed to be rezoned from 7(a) to C3. Land to the west is zoned RE1 under CCLEP 2022. The rezoning will not change the character of the locality or create any significant potential land use conflicts.

Adjoining land on the west, north and east sides is proposed to be zoned C4. Adjoining lots have existing dwelling houses. To the south, across Terrigal Drive, land is zoned R2 under CCLEP 2022.

The proposed rezoning will not create new potential conflicting land uses and the nursery will be able to continue operating as an existing prohibited use.



Figure 11 Birdies Nest Nursery, 249-251 Terrigal Drive Terrigal - Aerial

Figure 11 - Proposed Zones

Intensive Plant Agriculture, 759C and 1/759 The Entrance Road, Wamberal

These two adjoining land parcels are in the same ownership with a total site area of 1.51ha. Both lots contain a substantial area of irrigated plant growing areas and there is a large dwelling on each site.

There is no indication of retail sales from the site and consequently the use is characterised as intensive agriculture under IDO 122 and as horticulture under CCLEP 2022. The existing zone is 7(c2), which prohibits intensive agriculture, and the proposed zone is C4, which prohibits horticulture. The activity will remain a prohibited existing use.

Surrounding land to the south-west, west and north is proposed to be rezoned from 7(c2) to C4. Land to the east and south is zoned R2 under CCLEP 2022.

The proposed rezoning will not create new potential conflicting land uses and the horticultural activity will be able to continue operating as an existing prohibited use.



770A

770

770A

7

Figure 12 Intensive Plant Agriculture, 759C and 1/759 The Entrance Road Wamberal - Aerial

Figure 12a - Proposed Zones

Based on the assessment of land used for agriculture production, the planning proposal will not have an impact on existing agricultural land uses. The prohibition of extensive agriculture and horticulture in the C4 Zone is also assessed as having no impact on existing agricultural land uses and is consistent with the environmental objectives of the zone.

The assessment of land used for agricultural production includes an assessment of the adjoining land uses and the potential for land use conflicts resulting from the rezoning. It is considered that there will be no significant change in potential land use conflicts as a result of the planning proposal.

Coastal Management

Some fringe areas near Brisbane Water are identified as Coastal Environment Area and Coastal Use Area due to their proximity to Brisbane Water and creek lines. The proposal will not enable increased development or more intensive land use on land within a coastal vulnerability area or on land that is affected by a current or future coastal hazard in a local environmental plan or development control plan.

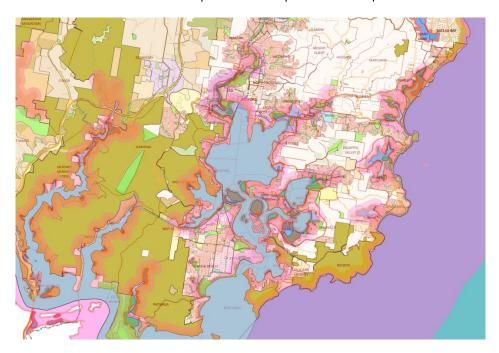


Figure: 13 - Coastal Management SEPP Mapping

Natural Resources

The planning proposal includes some land utilised for mining and extractive industries, or land within 500m of an extractive industry.

The following extractive industry sites are within Deferred Lands.

Extractive Industry	Address	Land Description	Proposed Zone	Existing Zone
Kincumber Quarry	45, 47, 46-56 Kerns Road	Lots 7, 8, 11, 12, 13, 32	C2, C3	7(a)
Rexdor Pty Ltd	Kincumber	and 33 DP2180		
The Sandman	1000-1002 Woy Woy Road	Lot 225	C2, C3	7(a)
Bulls Hill Quarry	Woy Woy Bay	DP755251		

The following deferred land is within 500m of an extractive industry.

Related Extractive Industry	Address of Properties Potentially Affected	Land Description	Proposed Zone	Existing Zone
Lawson Quarries 620 Wisemans Ferry Road Somersby	25R Goldsmith Road Somersby and Wirrinda Road Somersby	Lot 461 DP823612 Lot 15 DP261772	C2 C3	7(a)
Gosford Quarries Debenham Road Somersby	36 Kowara Road Somersby	Lot 9 DP755227	C2 C3	7(a)
Gosford Quarries Central Coast Hwy Kariong	Central Coast Hwy Kariong	Lot 8 DP802107	C2	5(a)

Kincumber Quarry, Kerns Road, Kincumber

The quarry occupies 8 adjoining cadastral parcels, which are within the deferred lands. The existing zone is 7(a), and proposed zones are C2 and C3. The existing zone prohibits quarries, and the proposed zones prohibit quarries. The activity will continue as an existing use.

Adjoining land is predominately proposed to be zoned C2 or C3. There are existing large lot residential and low density residential development to the south which may be subject to existing noise and air quality impacts, however, the zone translation has no effect on the existing operation of the activity.



Figure 14 Kincumber Quarry – Aerial Imagery

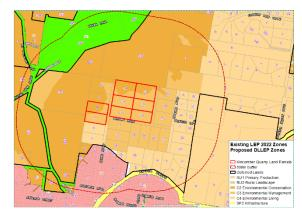
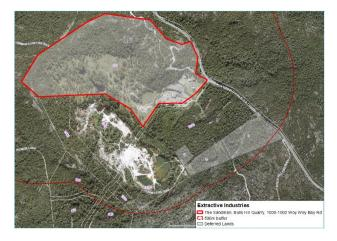


Figure 14a 500m Buffer with Proposed Zones

The Sandman, Bulls Hill Quarry, 1000-1002 Woy Woy Road Woy Woy Bay

The quarry occupies part of a large parcel and includes and landscape supply business. The site is within the Deferred Lands. The existing zone is 7(a), and proposed zones are C2 and C3. The existing zone prohibits quarries, and the proposed zones prohibit quarries. The activity will continue as an existing use.

Adjoining land is predominately proposed to be zoned C1 or C2. There are no nearby sensitive land uses and the zone translation has no effect on the existing operation of the activity.



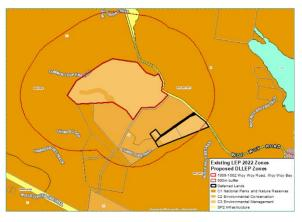


Figure 15 Bulls Hill Quarry - Aerial Imagery

Figure 15a 500m buffer and Proposed Zones

Lawson Quarries, 620 Wisemans Ferry Road Somersby

The quarry occupies part of a large parcel of land located about 450m to the west of the nearest Deferred Lands. The Pacific Motorway lies between the quarry site and the Deferred Land. (Figure 5)

The Deferred Land is proposed to be zoned C2 or C3. Intervening existing zones are RU1 and RU2. The zone translation has no effect on the existing operation of the activity.

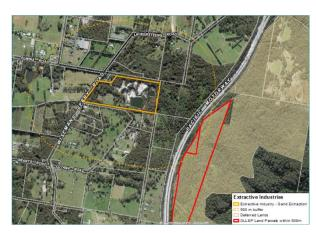


Figure 16 Lawson Quarry - Aerial Imagery

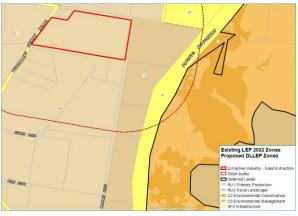


Figure 16a 500m Buffer with Proposed



Figure 16b Extract of SREP 9 Map (appears to incorrectly locate Lawson Quarry).

Gosford Quarries Debenham Road Somersby

The quarry occupies 5 cadastral parcels and is located about 200m to the south-west of the nearest deferred land. The land is proposed to be zoned C2 or C3. Intervening existing zone is RU2. The zone translation has no effect on the existing operation of the activity.



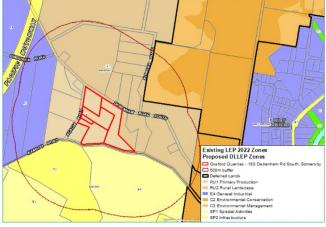


Figure 17 Gosford Quarry Somersby - Aerial Image

Figure 17a 500m Buffer and Proposed Zones

Gosford Quarries, Central Coast Hwy, Kariong

The quarry occupies 35 cadastral parcels and is located about 450m to the north-west of the nearest deferred land. The Pacific Motorway (Kariong Interchange) lies between the quarry and the deferred land. The land is proposed to be zoned C2. Intervening existing zone is C1 and E4 General Industrial. The zone translation has no effect on the existing operation of the activity.



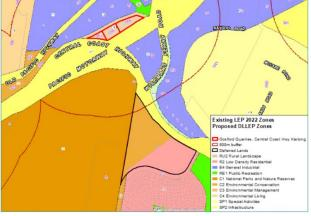


Figure 18 Gosford Quarry Kariong - Aerial Image

Figure 18a - 500m Buffer and Proposed Zones

Following an assessment of these identified sites it is considered that there is no significant impact on existing extractive industries as a result of the translation of zonings through the deferred lands planning proposal.

There are no impacts to drinking water catchments; the deferred lands are located outside of the nearby Mooney Dam and Ourimbah Creek drinking water catchments.

Indigenous and Non-Indigenous Cultural Heritage Items

There are no impacts to Indigenous and Non-Indigenous cultural heritage items. The proposal aims to convert existing zones to the equivalent standard instrument zone. There is no cultural heritage mapping available either within the Deferred Matters lands or within the Central Coast which to be applied as a data layer. Council will give further consideration to how these matters might be considered across the Central Coast, when Phase 3 of the Environmental Lands Review is undertaken to ensure that a Central Coast perspective is given to this issue, rather than a locality specific one, within the Deferred Matters lands.

Contaminated Land

Potentially contaminating land uses are identified in Table 1 of the *Contaminated Land Planning Guidelines* and Appendix 1 of the draft *Contaminated Land Planning Guidelines*. Council maintains a register of potentially contaminated land; a total of 6 potentially contaminated sites are located within the Deferred Lands Study Area, as listed in Table 8.

Table 8 Deferred Land listed in Council Register of Contaminated Land

Lot	Plan	Property Address	Existing Zone	Proposed	Existing	Notation in
No.	No.			Zone	Development	Register
3	746320	38 Broadwater Dr,	7(c2)	C4	House.	Potentially
		Saratoga				Contaminated
225	755251	1000-1002 Woy Woy Rd,	7(a)	C2, C3	Quarry, landscape	Potentially
		Woy Woy Bay			supplies.	Contaminated
6	30970	49 Alan St, Niagara Park	7(a)	C3	House	Potentially
						Contaminated
102	1126730	306-332 Empire Bay Dr,	7(c2)	C4	Service station.	Potentially
		Empire Bay	(LEP 351)			Contaminated
3	1157767	390 Avoca Dr,	7(c2)	C4	Service station.	Potentially
		Green Point				Contaminated
245	1255553	55 Mistview Cct,	7(a)	C2, C3	Stormwater	Known
		Forresters Beach			treatment basin.	Remediated

38 Broadwater Drive, Saratoga

Current Uses: Dwelling house and detached shed "workshop". No obvious existing use of the shed other than ancillary to the dwelling house.

Zone translation: 7(c2) to C4

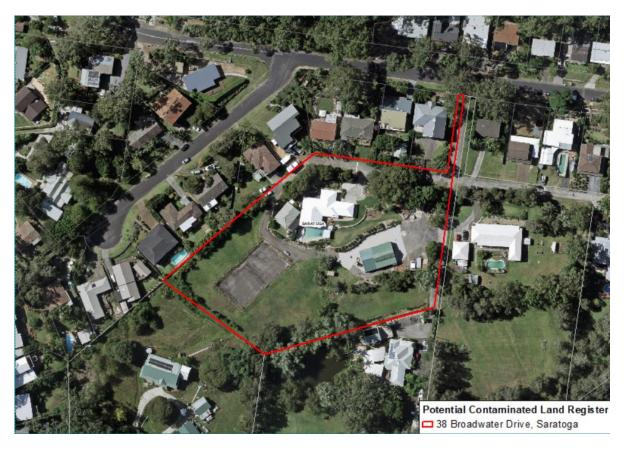
(a) Consideration of whether land is contaminated.

The site contains a large dwelling house and a large, detached shed. The Council register only notes "possible contamination originating from land use" without indicating a specific use. The nature of the contamination is likely to be localised and relatively minor.

(b) Is Council able to be reasonably satisfied that the land is suitable, or will be suitable after remediation, for all purposes that will be permitted in the proposed zone?

Any contamination of the land as a result of the use of the land is considered reasonably capable of remediation in accordance with the procedures and practices set out in the contaminated land planning guidelines.

(c) Is Council able to be reasonably satisfied that the land will be remediated before the land is used for any permitted purpose?



1000-1002 Woy Woy Rd, Woy Woy Bay

Current Uses: Quarry, landscape supples.

Zone translation: 7(a) to split zone C2/C3

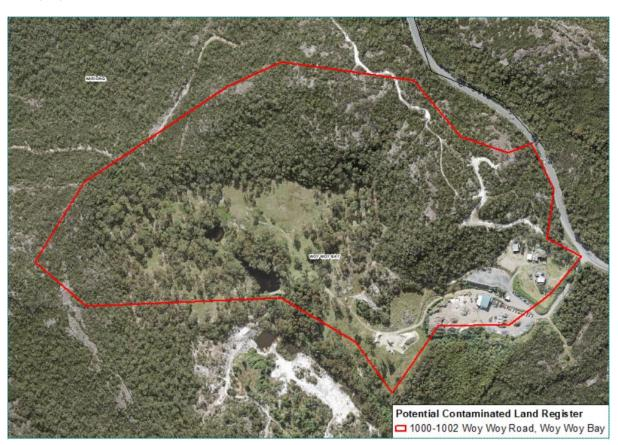
(a) Consideration of whether land is contaminated.

There is potential for some localised contamination around the landscape supplies office, equipment storage building and landscape materials storage bays.

(b) Is Council able to be reasonably satisfied that the land is suitable, or will be suitable after remediation, for all purposes that will be permitted in the proposed zone?

Any contamination of the land as a result of the use of the land as a quarry and for landscape supplies is reasonably capable of remediation in accordance with the procedures and practices set out in the contaminated land planning guidelines.

(c) Is Council able to be reasonably satisfied that the land will be remediated before the land is used for any permitted purpose?



49 Alan Street, Niagara Park

Current Uses: Dwelling house and detached shed "workshop". No obvious existing use of the shed other than ancillary to the dwelling house.

Zone Translation: 7(a) to C3

(a) Consideration of whether land is contaminated.

The site contains a large dwelling house and a large, detached shed and notated as "workshop" on site plans. The Council register only notes "possible contamination originating from land use" without indicating a specific use. The nature of the contamination is likely to localised and relatively minor.

(b) Is Council able to be reasonably satisfied that the land is suitable, or will be suitable after remediation, for all purposes that will be permitted in the proposed zone?

Any contamination of the land as a result of the use of the land is considered reasonably capable of remediation in accordance with the procedures and practices set out in the contaminated land planning guidelines.

(c) Is Council able to be reasonably satisfied that the land will be remediated before the land is used for any permitted purpose?



306-332 Empire Bay Drive, Empire Bay

Current Uses: Service Station

Zone Translation: 7(c2) to C4

(a) Consideration of whether land is contaminated.

The site contains a recently constructed service station. Current standards for the design, construction, management and monitoring of service stations are considered sufficient to prevent any major fuel storage failure without early detection. Some minor spillages may give rise to some minor localised contamination "hotspots".

(b) Is Council able to be reasonably satisfied that the land is suitable, or will be suitable after remediation, for all purposes that will be permitted in the proposed zone?

Any contamination of the land as a result of the use of the land is considered reasonably capable of remediation in accordance with the procedures and practices set out in the contaminated land planning guidelines.

(c) Is Council able to be reasonably satisfied that the land will be remediated before the land is used for any permitted purpose?



390 Avoca Drive, Green Point

Current Uses: Service Station

Zone Translation: 7(c2) to C4

(a) Consideration of whether land is contaminated.

The site contains a relatively newly constructed service station. Current standards for the design, construction, management and monitoring of service stations are considered sufficient to prevent any major fuel storage failure without early detection. Some minor spillages may give rise to some minor localised contamination "hotspots".

(b) Is Council able to be reasonably satisfied that the land is suitable, or will be suitable after remediation, for all purposes that will be permitted in the proposed zone?

Any contamination of the land as a result of the use of the land is considered reasonably capable of remediation in accordance with the procedures and practices set out in the contaminated land planning guidelines.

(c) Is Council able to be reasonably satisfied that the land will be remediated before the land is used for any permitted purpose?

The site is identified in Council's register of potential contaminated land. Assessment of any future application would include assessment under the provisions of *State Environmental Planning Policy*

(Resilience and Hazards) 2021. This will ensure the land will be remediated before the land is used for any new purpose.



55 Mistview Circuit, Forresters Beach

Current Uses: Stormwater treatment facility.

Zone Translation: 7(a) to split zone C2/C3

(a) Consideration of whether land is contaminated.

The site is recorded as being remediated.

(b) Is Council able to be reasonably satisfied that the land is suitable, or will be suitable after remediation, for all purposes that will be permitted in the proposed zone?

The site has been remediated and considered suitable for any permitted use.

(c) Is Council able to be reasonably satisfied that the land will be remediated before the land is used for any permitted purpose?

The site has been remediated.



Zone 7(a) land generally that may have been used for agricultural purposes, proposed to be Zone C3

- (a) Consideration of whether land is contaminated.
 - Based on the assessment in Section 3.3, the only potential risk of contamination of the identified land is from previous agricultural use.
- (b) Is Council able to be reasonably satisfied that the land is suitable, or will be suitable after remediation, for all purposes that will be permitted in the proposed zone?
 - Generally, potential residual contaminants from the application of fertilisers, insecticides, fungicides and herbicides are low level and relatively easily remediated. Localised "hot spots" associated with storage areas pose greater remediation effort but are usually very localised and remediation is considered manageable.
- (c) Is Council able to be reasonably satisfied that the land will be remediated before the land is used for any permitted purpose?
 - Detection of past agricultural and horticultural land uses is generally only achievable from analysis of historical aerial photos. Assessment of any future application would include assessment under the provisions of *State Environmental Planning Policy (Resilience and Hazards) 2021*. This will ensure the land will be remediated before the land is used for any new purpose, if required.

Summary of assessment under Ministerial Direction 4.4

In respect to land identified potentially contaminated in the Deferred Lands area:

- 1. The proposed new zones to apply to the land are environmental zones that provide for minor, low key development opportunity and the extent to which the zones permit a change of use is incidental and unavoidable in the context of the proposed "like for like" translation of zones.
- 2. The potential scope of contamination of each site has been considered and is generally concluded to be minor and limited in extent.
- 3. It is reasonable to conclude that the land will be suitable, if remediation is required, for the purposes permitted in the new zones.
- 4. Specific provisions are not required to be included in the planning proposal.

Requirement for Preliminary Investigation Report

Ministerial Direction 4.4 Remediation of Contaminated land provides:

Before including any land to which this direction applies in a particular zone, the planning proposal authority is to obtain and have regard to a report specifying the findings of a preliminary investigation of the land carried out in accordance with the contaminated land planning guidelines.

The Contaminated Land Planning Guidelines (1998) recognise that where a planning proposal covers a large area, it is difficult for a Planning Authority to be satisfied that every part of the subject land is suitable for the proposed uses in terms of contamination at the planning proposal stage. The Guidelines state:

"In these cases, the rezoning should be allowed to proceed, provided measures are in place to ensure that the potential for contamination and the suitability of the land for any proposed use are assessed once detailed proposals are made".

The maintenance of the contaminated land register coupled with the provisions of *State Environmental Planning Policy (Resilience and Hazards) 2021* (an EPI) ensure that contaminated or potentially contaminated land will be further investigated before land use changes occur.

Acid Sulfate Soils

The proposal aims to convert existing zones to the equivalent standard instrument zone, land subject to Class 1 or Class 2 acid sulfate soils is recommended to be zoned C3 Environmental Management in accordance with LEP Practice Note 09-002. Consolidated LEP Clause 7.1 Acid Sulfate Soils will trigger any need for development consent for all classes of land. The Acid Sulfate Soil mapping to be applied is derived from the *Acid Sulfate Soil Risk Maps* held by DPE. The Acid Sulfate Soils mapping will be consistent with the mapping applied to the majority of the LGA under CCLEP 2022.

Mine Subsidence

There are no impacts to Mine Subsidence as no Mine Subsidence areas are located within the study area.

Has the planning proposal adequately addressed any social and economic effects?

Social Issues

The planning proposal will provide greater certainty to land-owners and property investors by standardising planning provisions under one LEP and enabling the same land use activities for the deferred lands that are already in place for environmental zones in the remainder of the Local Government Area.

Economic Impacts

The planning proposal will enable a modest increase in the potential for housing such as permitting secondary dwellings in some areas. This will encourage intergenerational living and opportunities for ageing in place; this will have positive flow-on effects to the local economy.

Section D – State and Commonwealth Interests

Is there adequate public infrastructure for the planning proposal?

The proposal does not rely on the provision of adequate public infrastructure, such as roads and services as the intended outcome is to zone the deferred lands area to an equivalent zone under the standard instrument.

What are the views of state and federal public authorities and government agencies consulted in order to inform the Gateway determination?

Consultation with the following agencies has been undertaken in accordance with the Gateway determination, and a summary of agency comments is provided in the table below:

Table 9: Agency Consultation

Agency	Comments
Commonwealth Department of Environment & Energy (Relevant Authority Environmental Land)	No comment.
Darkinjung Local Aboriginal Land Council (Affected landholder)	No comment.
Department of Planning and Environment (Relevant Authority)	Gateway determination (see Supporting Documentation to this planning proposal).
Department of Primary Industries – Agriculture (Relevant Authority)	The Gateway Determination contains a condition which requires the exhibition version of the Planning Proposal to include a summary of all sites that will be impacted by changing land use permissibility and how any conflicts are proposed to be addressed, including any existing agricultural lots that will be translated into a conservation zone. NSW DPI requests that it be given the opportunity to review this detailed information during the public exhibition period so it can provide a more detailed response, if necessary, in relation to the land parcels being used for agricultural production. NSW DPI recommends that Council give careful consideration to the potential for permitted land uses to create land use conflict with agricultural operations on the deferred land. It is recommended that where changes to the permissibility of land uses on adjoining land could lead to incompatibility with
	agricultural production, a land use conflict risk assessment (LUCRA) is undertaken to support the planning proposal. Council Response:

Agency	Comments
	Council has undertaken an assessment of potential land use conflicts, and this is discussed in the planning proposal. DPI will have further opportunity to comment on the assessment of conflicts during public exhibition.
Department of Industry – Crown land (Affected landholder)	Crown roads are generally zoned consistent with the adjoining land use. Reserve 170044 is managed by Council and the suggested land use zoning of "C3 Environmental Management" is consistent with the sites current use which appears to be unoccupied bushland. Crown Lands has reviewed Central Coast Council's draft Deferred Lands Planning Proposal (PP-2022-3770) and has no comments.
Environment Protection Authority (Relevant Authority – Environmental Land)	Based on the information provided, the EPA has no comment on this proposal.
Local Land Services (Relevant Authority Environmental Land)	No comment.
NSW Rural Fire Service Department of Family and Community Services (Relevant Authority Environmental Land)	The NSW RFS has considered the information submitted and subsequently raise no concerns or issues in relation to bush fire.
	EHG suggests that it is critical that council does correct analysis of constraints when adopting the changed zonings because they are not directly equivalent to the previous zonings. A comparison of existing allowable land uses with those proposed may be of value in this regard.
DPE - Biodiversity and Conservation Division, Environment and Heritage Group (Relevant Authority)	EHG considers that the new zonings do not adequately or equivalently address environmental matters or deal with COSS land well. EHG recommends that Council do a constraints assessment to justify the choice of zones. It is likely that split zonings will result from this process, but Council should consider whether having three different zonings for some sites (as is currently the case) is suitable.
	EHG also suggests that reducing the ability for further subdivision of land with high ecological value, bushfire risk or flood risk should be considered as a priority.
	Council Response:
	A comparison of existing permitted uses and proposed uses under the translated zoning have been undertaken as requested. The planning proposal does not include COSS lands. A constraints assessment has been undertaken as part of the environmental

Agency	Comments
	attribute assessment and has informed the proposed zone translations. Split zonings best reflect the environmental attributes of the site and provide more certainty to landowners rather than less certainty.
	The planning proposal does not propose a reduction to minimum lot size.
Transport for NSW-RMS (Affected landholder)	TfNSW provided the following comment: 'Given the proposed re-zonings are to a conservation zoning, it is unlikely to generate a significant additional traffic impact on our network. Although some lots are adjacent to State Roads, they don't appear to be in locations where we have committed projects. If new residential dwellings are possible as a result of this re-zoning, access should be provided via the local road network where possible.'
Department of Regional NSW – Mining, Exploration and Geoscience (Relevant Authority)	MEG-GSNSW reviewed the planning proposal and has no resource sterilisation concerns.

Part 5 Community Consultation

Previous Consultation: Submissions (CCLEP 2022 & Urban Edge Zone Review)

The Deferred Lands were proposed to be rezoned as part of the consolidated Central Coast LEP amendment. A total of 156 submissions were received directly in relation to the Deferred Matters land during public exhibition of CCLEP 2022. The majority of submissions objected to proposed zonings that did not reflect the use and environmental value of the land. The deferred lands were removed from this amending LEP so that the methodology could be reviewed and improved. This planning proposal has adopted a different methodology to the previous Environmental and Urban Edge Zone Review and the majority of submission objections have now been resolved.

The environmental attribute assessment undertaken for this proposal has accounted for the environmental value of the land and a split zone methodology has been adopted. Council will provide the DPE with further information on how feedback received during public exhibition of CCLEP 2022 has been considered and addressed where necessary.

The planning proposal will be made available for **28** days for community/agency consultation and undertaken in accordance with the requirements made by the Gateway determination.

It is expected that the proposal will be made available at the following locations:

- Wyong Administration Building: 2 Hely Street, Wyong;
- Council's website: centralcoast.nsw.gov.au

Part 6 Project Timeline

Table 5: Key Project Timeframes

Action	Timeframe and/or Date
Anticipated commencement date (date of Gateway determination)	24/10/22 07/12/22
Anticipated timeframe for the completion of required technical information	19/07/23
Timeframe for government agency consultation (pre and post exhibition as required by Gateway determination)	21 days
Commencement and completion dates for public exhibition	11/10/23 to 10/11/23
Dates for public hearing (if required)	N/A
Timeframe for consideration of submissions	2 months
Timeframe for consideration of a proposal post exhibition	2 months 22/01/24
Date of submission to the Department to finalise LEP	19/02/24
Anticipated date RPA will make the plan (if delegated)	24/05/24
Anticipated date RPA will forward to the Department for notification	31/05/24

Supporting Documentation

 Table 6:
 Supporting Documentation to the Planning Proposal

No.	Document
01 Assessment and Endorsement	
A.	Council Report and Minutes – 27 April 2021
B.	Central Coast Regional Plan 2041 Assessment
C.	Central Coast Local Strategic Planning Statement
D.	Central Coast Community Strategic Plan Assessment
E.	Gateway Determination

01

Assessment & Endorsement

1 A. Council Report and Minutes

1 B. Central Coast Regional Plan Assessment

CCRP 2041

Direction	Applicable	Assessment/Comment
Objective 1: A prosperous Central Coast with more jobs close to home	No	The proposal does not include employment land.
 Strategy 1.1 Following completion of the Hunter- Central Coast REZ, local strategic planning should consider: opportunities to leverage new employment in energy intensive industries that benefit from proximity to the energy infrastructure within the renewable energy zone. the proximity of sensitive land uses and ensure they do not encroach upon these areas. 	No	The proposal does not include land in the Hunter-Central Coast REZ.
 Strategy 1.2 Planning proposals for new employment lands will demonstrate they: are located in areas which will not result in land use conflict. can be adequately serviced and any biodiversity impacts are manageable. respond to the employment land needs identified for that local government area. 	No	The proposal does not include employment land.
 Strategy 1.3 Local strategic planning should consider: how existing employment land areas, including those that provide urban services, will be retained unless opportunities for urban renewal arise through the relocation of industry. if there is sufficient supply of vacant, serviced employment land providing capacity for a range of different sized employment enterprises. the employment land needs for the local government area and identify flexible planning and development control frameworks to support their growth. opportunities to facilitate growth in logistics, circular economy, new economic enterprises and industries and their supply chains. the suitability of transport interchanges and bypasses for employment lands in consultation with Transport for NSW lands around the interchanges of the M1 Pacific Motorway should be used for employment activities that benefit from easy 	No	The proposal does not include employment land.

Direction	Applicable	Assessment/Comment
 access to key markets such as manufacturing, logistics and warehousing lands around the interchanges of the M1 Pacific Motorway should be used for employment activities that benefit from easy access to key markets such as manufacturing, logistics and warehousing the proximity of sensitive land uses and ensure they do not encroach upon these interchanges. 		
Strategy 1.4		
 Local strategic planning should consider: alignment with the NSW Waste and Sustainable Materials Strategy 2041 and the seven circular economy principles identified in this plan opportunities to support the circular flow of materials by enabling new remanufacturing, resource recovery, re-use and recycling facilities and the expansion of existing circular economy facilities the location of circular economy facilities and existing waste management centres, and ensure sensitive land uses do not encroach on these areas or limit their future expansion opportunities to promote circular economy outcomes through local policy guidance and development controls relating to building design, materials, construction, and waste management. 	No	The proposal does not include employment land or circular economy proposals.
 Strategy 1.5 Planning proposals for power station sites identified as regionally significant growth areas will be supported by a place strategy which demonstrates how land use outcomes: maximise employment generation or will attract visitors to the region make use of voids and/ or site infrastructure such as rail loops, hard stand areas, power, water and road access supports the growth of adjoining industrial areas or settlement areas enhance corridors within the landscape such as biodiversity corridors or disused infrastructure corridors complement areas with special amenity value such as critical industry clusters, open space, villages and residential areas have considered the existing and likely future uses of adjoining land and will avoid land use conflict 	No	The proposal does not include power stations or employment generating development.

Direction	Applicable	Assessment/Comment
 align with any specific guidance in the district planning priorities section of this plan. 		
Objective 2: Support the right of Aboriginal residents to economic self-determination	No	The proposal does not include any land identified in the Darkinjung Development Delivery Plan.
 Strategy 2.1 Local strategic planning will align with the Aboriginal land planning outcomes identified in any development delivery plan within the LGA to: account for local Aboriginal community interests and aspirations in strategic planning decision-making further partnerships with the Aboriginal community and build the delivery capacity of Darkinjung LALC maximise the flow of economic, social and cultural benefits generated by land ownership to Aboriginal residents streamline assessment processes for Darkinjung LALC. 	No	The proposal does not include any land identified in the Darkinjung Development Delivery Plan.
Objective 3: Create 15-minute neighbourhoods to support mixed, multi-modal, inclusive and vibrant communities	No	The planning proposal is focused toward consolidating current environmental controls under IDO 122 and GPSO into the standard instrument format and does not consider 15-minute neighbourhoods.
Strategy 3.1 Local strategic planning will identify the location of urban core, general urban, inner suburban and general suburban contexts that apply to the LGA and consider strategies to achieve 15-minute neighbourhoods in the various urban and suburban areas.	No	The proposal does not include residential development.
Strategy 3.2 Planning proposals that propose a residential, local centre or commercial centre zone will not prohibit the following land uses within urban core, general urban, inner suburban and general suburban contexts: • business premises • restaurants or cafes • take-away food and drink premises • neighbourhood shops and supermarkets • educational establishments • early education and care facilities • health services facilities	No	The proposal does not include residential development.

Direction	Applicable	Assessment/Comment
markets		
community facilities		
recreation areas.		
 Strategy 3.3 Planning proposals will incorporate: a small neighbourhood centre if the proposed residential yield exceeds 1,500 dwellings or a large neighbourhood centre if the proposed residential yield exceeds 4,000 dwellings. The neighbourhood centre will: support a floor area informed by a local retail demand analysis have enough developable area to accommodate the uses over one level with at grade parking to reduce costs be located to maximise its convenience for the vast majority of residents of which it serves be located in a high profile location (i.e. main 	Applicability	The proposal does not include residential development.
 arterial road or precinct with strong pedestrian traffic) be supported by a walkable catchment and pedestrian friendly environment. 		
Strategy 3.4 Local strategic planning should consider developing local infrastructure and street design guidelines and controls to achieve safe, accessible and attractive streets for all modes of transportation, as well as trails, parks and public spaces that will encourage active living, community interaction and opportunities to integrate nature in neighbourhoods.	No	The proposal does not include residential development or related infrastructure.
Strategy 3.5 Local strategic planning will propose goals and strategies to make a cooler region by greening urban areas, buildings, transport corridors and open spaces to enhance the urban forest.	No	The proposal does not include urban areas. However, the proposal will encourage the continued retention of environmental land and conservation of existing vegetation.
Strategy 3.6 Local strategic planning should consider strategies to ensure 90% of houses are within a 10-minute walk of open space, recreation areas or waterways.	No	The proposal does not include urban areas or residential development.
Objective 4: An interconnected Central Coast without cardependent communities	No	The proposal does not include future growth areas or local infrastructure.

Direction	Applicable	Assessment/Comment
Strategy 4.1 Local strategic planning will consider aligning active transport strategies (within and across LGA boundaries) with future growth areas and local infrastructure contribution plans to ensure development supports movement through walking and cycling. Councils may consider minimum bicycle parking standards to reflect the aspirations of 15-minute neighbourhoods in the urban core, general urban, inner suburban and general suburban contexts.	No	The proposal does not include future growth areas or local infrastructure.
 Strategy 4.2 Local strategic planning will consider transport initiatives to complement increased diversity of land uses and housing typologies in neighbourhoods by: rolling out low-speed zones supported by physical changes to the road environment upgrading existing paths and streets, with more crossing opportunities, and better landscaping, shading and lighting planting trees along streets and paths re-allocating vehicle lanes to other public space within and around key destinations prioritising pedestrian movements in and around key destinations, including at traffic signals using low-cost and/or temporary infrastructure to trial or test local initiatives streamlining processes for community or council led local walking, cycling and place making initiatives using technology to improve places and movements. 	No	The proposal does not include future growth areas or residential development.
 Strategy 4.3 Local strategic planning will consider opportunities to: connect existing coastal walkways and cycleways to enhance the user experience and link coastal towns and villages integrate walking and cycling networks into the design of new communities prioritise walking and cycling in areas around schools, health services, aged care facilities, sporting, cultural and recreational facilities explore ideas from the Streets as Shared Spaces program 	No	The proposal does not include provision of walkways and cycle paths.
Strategy 4.4 Local strategic planning should consider maximum parking limits in neighbourhoods and	No	The proposal does not include urban uses and

Direction	Applicable	Assessment/Comment
centres well served by walking, cycling and public transport and consider opportunities for park and ride, carpooling, car sharing and other initiatives that facilitate a reduction in private motor vehicle dependency.		associated provisions for parking.
Strategy 4.5 Local strategic planning will spatially identify key activity destinations and key transit corridors and consider strategies to integrate land use and transport planning in collaboration with Transport for NSW.	No	The proposal does not include key activity destinations or key transit corridors.
 Strategy 4.6 Local strategic planning should be integrated with transport planning to ensure: places maximise sustainable transport opportunities, including active and public transport that supports the creation of a compact urban area ease of use and connection across the network, including mobility, accessibility, parking and how people get to and from transport inclusive and accessible systems for people of all ages and abilities. 	No	The proposal does not include urban areas or transport corridors.
Strategy 4.7 Local strategic planning will ensure land enables the long-term fast rail vision by preventing incompatible development occurring near alignments once corridors are identified.	No	The proposal does not propose incompatible development near or within the existing rail corridor.
 Strategy 4.8 Local strategic planning will consider opportunities to: protect, maintain and improve the existing and approved freight transport networks balance the need to minimise negative impacts of freight movements on urban amenity with the need to support efficient freight movements and deliveries limit incompatible uses in areas expected to have intense freight activity limit incompatible freight uses in and near residential areas. 	No	The proposal will not impact upon freight movement or transport networks.
Objective 5: Plan for 'nimble neighbourhoods', diverse housing and sequenced development	No	The proposal does not include residential development.
Strategy 5.1 Local strategic planning should consider the following benchmarks as a guiding principle:	No	The proposal does not include residential development.

	Dire	ction	Applicable	Assessment/Comment
District	Infill	Greenfield		
Central Lakes	60%	40%		
Narara district	80%	20%		
Tuggerah district	80%	20%		
amendments controls that for the urban	ic planning to plannin reflect the core, gene	will consider g and development desired density targets ral urban, inner Jburban contexts.	No	The proposal does not include future growth area existing urban areas or residential development.
following hou zones that ap inner suburb • attached o • boarding • dual occu • group hou • multi dwe • secondary	posals will i using typolo oply to urba an and gen dwellings houses pancies		No	The proposal does not include residential development.
opportunities innovative ho prefabricated printed hous	ic planning s to suppor ousing solut I and manu ing, and tin	will consider t community driven tions, such as factured housing, 3-D y houses, where they are opriately located.	No	The proposal does not include residential development.
Strategy 5.5 Local strateg the propo Aborigina increasing need co-led pla	ic planning ortion and a I people an g, stable or anning and injung LALC	will consider: vailability of housing for d whether this is decreasing relative to development initiatives that leverage its social	No	The proposal does not include residential development.
Strategy 5.6 Local strateg preparing an	ic planning affordable	should consider housing contributions t of the department.	No	The proposal does not include residential development or affordable housing.
_	ic planning	should consider ith affordable housing	No	The proposal does not include residential

Direction	Applicable	Assessment/Comment
providers and identify sites that may be suitable for supported and specialist accommodation taking account of: • local housing needs • sites with access to relevant facilities, social infrastructure and health care, and public transport • the increasing need for accommodation suitable for people with health conditions.	жрысаыс	development or affordable housing.
· · ·		
Strategy 5.8 Local strategic planning should consider planning for appropriate locations for lifestyle villages, such as locations within 800m of local and strategic centres or key transit corridors. Where lifestyle villages are proposed outside these locations, the village or community should be on unconstrained sites and have: • reticulated water and sewer • indoor and outdoor recreation facilities adequate for the number of proposed residents such as bowling greens, tennis courts, golf course, swimming pool, or off leash dog park • community facilities that promote gathering and social connections such as a restaurant, community hall, or community garden • access to bus services providing frequent trips to local centres and shops	No	The proposal does not include lifestyle villages.
Strategy 5.9 Local strategic planning should consider the demand for hotels, motels and short-term rental accommodation.	No	The proposal does not include hotels, motels or short-term rental accommodation.
Objective 6: Conserve heritage, landscapes, environmentally sensitive areas, waterways and drinking water catchments	Yes	The proposal aims to maintain and conserve environmentally sensitive areas by updating the environmental framework in accordance with PN 09-002 – Environmental Protection Zones, making lot size recommendations, and providing an LEP clause that provides exceptions to minimum lot size for the purposes of biodiversity conservation.
Strategy 6.1 Local strategic planning will protect important environmental assets by: • seeking advice from local Aboriginal knowledge holders to find common	Yes	The proposal will recognise areas of high environmental value in the LEP through the conversion of existing zones under IDO 122 and GPSO

approaches that will support the health and wellbeing of Country maintaining and enhancing areas of high environmental value recognising areas of high environmental value in local environmental plans considering opportunities for biodiversity offsetting in areas of high environmental value minimising potential development impacts on areas of high environmental value and biodiversity corridors by implementing the 'avoid, minimise and offset' hierarchy improving the quality of, and access to, information relating to areas of high environmental value implementing appropriate measures to conserve areas of high environmental value identify, map and avoid, where possible, areas of high environmental value that occur within urban growth 'investigation' areas of this regional plan and local strategic plans	Applicable	into the standard instrument format and in accordance with PN 09-002 – Environmental Protection Zones. Lot size recommendations will also ensure environmental management lands will not be vulnerable to land fragmentation.
 Strategy 6.2 Local strategic planning will: identify regionally and locally significant biodiversity corridors and a framework for where conservation priorities and opportunities can be secured. The level of protection afforded to biodiversity corridors should be commensurate with the contribution they make to the wider ecological network consider the location and function of biodiversity corridors when determining future urban growth areas. 	Yes	The proposal and accompanying Land Use Assessment has considered Council's Biodiversity Strategy which identifies regionally and locally significant biodiversity corridors.
Strategy 6.3 Local strategic planning should consider opportunities to strengthen the Coastal Open Space System by expanding its links and extending new corridors to balance growth in the north of the region and protect the network of natural areas across the region.	Yes	The planning proposal is focused toward consolidating existing environmental controls under IDO 122 and GPSO into the standard instrument format. Further work on a region-wide environmental zoning framework will have regard to planning for the Coastal Open Space System.
Strategy 6.4 Planning proposals must ensure the biodiversity network is protected within an appropriate conservation zone unless an alternate zone is	Yes	An environmental attribute assessment has been undertaken for all land in the deferred lands area. The environmental attribute

Direction	Applicable	Assessment/Comment
justified following application of the avoid, minimise, offset hierarchy.		assessment considered the relevant attributes of the biodiversity network identified in PN 09-002 – Environmental Protection Zones including coastal wetlands, rainforests, riparian corridors, land containing EEC's etc.
Strategy 6.5 Planning proposals should promote enterprises, housing and other uses that complement the biodiversity, scenic and water quality outcomes of biodiversity corridors. Particularly, where they can help safeguard and care for natural areas on privately owned land.	No	The planning proposal is focused toward consolidating existing environmental controls under IDO 122 and GPSO into the standard instrument format.
Strategy 6.6 Local strategic planning will ensure all known places, precincts, landscapes and buildings of historic, scientific, cultural, social, archaeological, architectural and aesthetic significance to the region are identified and protected in planning instruments.	Yes	The proposal will not impact on heritage significance and encourages the retention of existing heritage by transferring some existing heritage items under IDO 122 into the Central Coast LEP heritage schedule.
Strategy 6.7 Local strategic planning will consider Aboriginal cultural and community values in future planning and management decisions.	No	The proposal will not impact on Aboriginal cultural and community values.
Strategy 6.8 Local strategic planning will identify and protect drinking water catchments and storages ensuring that incompatible land uses will not compromise future water security.	No	The proposal is not located within any drinking water catchments.
Strategy 6.9 Local strategic planning should identify opportunities to rehabilitate critical waterways in partnership with Local Land Services.	No	The proposal does not include rehabilitation of critical waterways.
Strategy 6.10 Local strategic planning will ensure identification of future urban growth areas has considered water infrastructure needs within drinking water catchments.	No	The proposal does not include future urban growth areas.
Strategy 6.11 Local strategic planning will support the sustainable growth of recreation and tourist facilities in inland and coastal lakes and encourage non-polluting passive enjoyment where possible whilst maintaining a natural shoreline.	No	The proposal does not include a change to recreation areas or tourist facilities.

Direction	Applicable	Assessment/Comment
Strategy 6.12 Planning proposals will demonstrate that development within a drinking water catchment or sensitive receiving water catchment will achieve a neutral or beneficial effect on water quality.	No	The proposal is not located within any drinking water catchments.
Objective 7: Reach net zero and increase resilience and sustainable infrastructure	Yes	The proposal is intended to protect areas of high environmental value and prevent land fragmentation.
 Strategy 7.1 Local strategic planning will: identify opportunities to increase active transport choices establish minimum electric vehicle parking requirements in new development consider opportunities to deliver micromobility transport infrastructure in areas of the region where topography, distance or climate makes walking and cycling challenging. 	No	The proposal does not include active transport.
Strategy 7.2 Local strategic planning should support the rollout of electric vehicle charging infrastructure by identifying potential sites for charging stations, including council-owned land, and how these locations can be activated as places.	No	The proposal does not include electric vehicle charging infrastructure.
Strategy 7.3 Local strategic planning must protect and enhance the region's carbon sinks.	Yes	The proposal is intended to protect areas of high environmental value, including wetlands and forests.
Strategy 7.4 Local strategic planning should ensure that air quality considerations are integrated into decision making at the earliest stage of planning processes.	No	The proposal does not include development that would impact air quality.
Strategy 7.5 Planning proposals must protect sensitive land uses from sources of air pollution, such as major roads, railway lines and designated freight routes, using appropriate planning and development controls and design solutions to prevent and mitigate exposure and detrimental impacts on human health and wellbeing.	No	The proposal does not include development of any kind and will not have any air pollution impacts.
Strategy 7.6 Local strategic planning will consider pathways to build resilience, reduce vulnerabilities, and support initiatives that can transform the region	Yes	The proposal is intended to protect areas of high environmental value, which will encourage environmental resilience,

Direction	Applicable	Assessment/Comment
		and reduce the impacts of climate change.
 Strategy 7.7 Local strategic planning will demonstrate alignment with the NSW Government's natural hazard management and risk mitigation policy framework including: Planning for Bushfire Protection 2019 NSW Coastal Management Framework Floodplain Development Manual and the Flood Prone Land Policy Planning for a more resilient NSW: A strategic guide to planning for natural hazards and any other natural hazards guidance that is released. 	Yes	The proposal does not include development of any kind and aligns with the NSW Government's natural hazard management and risk mitigation policies.
 Strategy 7.8 Local strategic planning will ensure future residential areas are not planned in areas where: residents are exposed to a high risk from bush fire, flood and/or coastal hazards, considerate of how these may be impacted by climate change evacuation is likely to be difficult during a bush fire or flood due to its siting in the landscape, access limitations, hazard event history and/or size and scale any existing residential areas may be placed at increased risk and increased development may cause evacuation issues for both existing or new occupants. 	No	The proposal does not include future growth areas.
 Strategy 7.9 Local strategic planning will: map areas that are projected to be affected by sea level rise and other coastal hazards to limit the potential exposure of new development to these hazards be consistent with any relevant coastal management program adopted and certified for that area consider opportunities to adapt existing settlements at risk of exposure to sea level rise and coastal hazards in accordance with the NSW Coastal Management Framework, such as: raising houses and roads relocating or adapting infrastructure to manage coastal hazard risks, such as ingress of tidal water into stormwater systems and/or undertaking beach nourishment 	No	The planning proposal is focused toward consolidating existing environmental controls under IDO 122 and GPSO into the standard instrument format. The proposal does not involve coast-front land. Further work on a regionwide environmental zoning framework will have regard to sea level rise and coastal hazards.

Direction	Applicable	Assessment/Comment
 consider opportunities to maintain natural coastal defences against sea level rise, such as: maintaining or expanding coastal and riparian buffer zones replanting and protecting coastal dune systems fencing creeks and rivers to keep livestock out, limit erosion and protect water quality controlling invasive species and/or protecting and restoring mangroves and salt marsh areas to limit flooding, inundation and erosion. 		
Objective 8: Plan for businesses and services at the heart of healthy, prosperous and innovative communities	No	The planning proposal does not include business or employment zones.
Strategy 8.1 Local strategic planning should consider: encouraging resilient, accessible and inclusive hubs with a range of uses including town centre uses, night-time activities and civic, community, social and residential uses focussing commercial and retail activity in existing commercial centres identifying locations for mixed use and/or housing-led intensification in and around centres and main streets to strengthen and support existing uses while enhancing local character and heritage assets accessibility and attractive active and public transport access from adjoining neighbourhoods both within and to centres and main streets activating centres and main streets though active street frontages, restaurant/café seating, digital connectivity, outdoor entertainment, community gardens, placemaking initiatives and events ensuring centres and main streets are the primary locations for commercial activity and contributors to the local as well as district-wide economy and that new areas complement the function of existing centres and main streets managing parking to encourage active streets and public spaces and reinforce compact centres	No	The proposal relates to environmental lands located outside of existing town centres.

Direction	Applicable	Assessment/Comment
 providing well-designed built and natural shade for comfort and protection against overexposure to UV radiation enabling a diverse range of tourism accommodation and attractions in centres and particularly main streets. 		
Strategy 8.2 Planning proposals will accommodate new commercial activity in existing centres and main streets unless it forms part of a proposed new community or is an activity that supports a 15-minute neighbourhood.	No	The proposal relates to environmental lands located outside of existing town centres.
 Strategy 8.3 Local strategic planning should consider: opportunities to promote the night-time economy in suitable centres and main streets, particularly where night-time public transport options are available how to improve access, inclusion and safety, and make public areas welcoming for consumers and workers diversifying the range of night-time activities undertaken, including extending opening hours for shops, cafes, libraries, galleries and museums addressing the cumulative impact of high concentrations of licensed premises and other noise generating activities to manage land use conflict in these areas fostering the relationships between the creative industries, live performance and the night-time economy as a place of cultural work and production. 	No	The proposal relates to environmental lands located outside of existing town centres.
 Strategy 8.4 Local strategic planning should consider: identifying knowledge and innovation clusters and specialist industries in the local government area opportunities to consolidate their growth and allow them to intensify and specialise over time supporting the co-location of mutually supportive and value-adding activities that do not compromise the primary function of the cluster emerging industries and technologies and opportunities to support their growth. 	No	The planning proposal is focused toward consolidating existing environmental controls under IDO 122 and GPSO into the standard instrument format and does not consider special industries or industry clusters.
 Strategy 8.5 Local strategic planning should consider: identifying towns and villages which have a strong tourism presence and/ or serve as 	No	The proposal does not include tourism development.

Direction	Applicable	Assessment/Comment
gateways to visitor experiences in surrounding areas supporting a diverse range of tourism development in these areas, including events and place-making initiatives which celebrate the local community, heritage and Country implementing planning and development controls which support nature-based and agri-based tourism while maintaining scenic views and amenity, environmental or cultural values, or primary production activities of that locality identifying opportunities to leverage digital technology and infrastructure to enhance the visitor experience; and identifying strategies to grow active transport connections both within tourism gateways and their surrounding landscape. serviced apartments should be promoted in town centres and regionally significant growth areas where they are well-connected by public transport.	Аррисаріе	Assessment/Comment
 Strategy 8.6 Planning proposals to facilitate tourism activities will: demonstrate that the scale and type of tourism land use proposed can be supported by the transport network and complements the landscape setting be compatible with the characteristics of the site and existing and likely future land uses in the vicinity of the site demonstrate that the tourism land use would support the function of nearby tourism gateways or nodes be supported by an assessment prepared in accordance with the Department of Primary Industries' Land Use Conflict Risk Assessment Guide if the use is proposed on or in the vicinity of rural zoned lands. 	No	The proposal does not include tourism development.
Objective 9: Sustain and balance productive rural landscapes	No	The proposal does not include rural zones or rural landscapes.
Strategy 9.1 Planning proposals will consider the location of mineral and energy resources, mines and quarries and ensure sensitive land uses would not encroach on those operations. A noise study may be required to demonstrate impacts on the operations can be avoided or mitigated.	No	The proposal does not impact on mineral and energy resources.

Direction	Applicable	Assessment/Comment
 Strategy 9.2 Local strategic planning should consider: protecting important agricultural lands, rural industries, processing facilities and supply chains from land uses which may result in land use conflict or fragmentation opportunities to promote the diversification and innovation of agricultural activities and ways to facilitate the upscaling of productivity without acquiring more land supporting activities to value-add and provide additional income streams for farmers ensuring the impacts of development on aquatic habitats in aquacultural estuaries are minimised to support aquaculture. 	No	The proposal does not include rural or agricultural lands.
Strategy 9.3 When identifying expansion opportunities for rural towns and villages (including rural-residential), local strategic planning should consider the location of primary production and conservation lands and determine appropriate rural town and village growth boundaries to limit the encroachment of development into areas that have important agricultural, ecological, scenic or heritage value.	No	The proposal does not include expansion opportunities for rural towns and villages.
Strategy 9.4 Planning proposals to expand rural town and village growth boundaries will be supported by an assessment prepared in accordance with the Department of Primary Industries' Land Use Conflict Risk Assessment Guide to limit or avoid conflicts between residential uses and agricultural activities	No	The proposal does not include expansion opportunities for rural towns and villages.

1 C. Central Coast Council Local Strategic Planning Statement (LSPS) Assessment

Urban Management Strategy	Key Initiative	Planning Priority	Action	Comment
Create a sustainable region	Environmental	Protect and expand the Coastal Open Space System (COSS) in addition to a Biodiversity Strategy that maps, protects, and cherishes natural areas and ecosystems	Develop and implement a zoning framework to inform the application of environmental land use zones	The proposal is part of a staged approach to implementing a zoning framework to inform the application of

Urban Management Strategy	Key Initiative	Planning Priority	Action	Comment
			for all environmental land	environmental land use zones for all environmental land

1 D. Community Strategic Plan Assessment

Objective/Requirement	Comment
GREEN	
ENVIRONMENTAL RESOURCES FOR THE FUTURE	
E1 Educate the community on the value and importance of natural areas and biodiversity and encourage community involvement in caring for our natural environment E2 Improve water quality for beaches, lakes and waterways including minimising pollutants and preventing litter entering	The proposal will encourage community involvement in protecting natural areas through the public exhibition process. The proposal will reinforce appropriate land use zonings that protect existing
our waterways	waterways.
CHERISHED AND PROTECTED NATURAL BEAUTY	
F1 Protect our rich environmental heritage by conserving beaches, waterways, bushland, wildlife corridors and inland areas and the diversity of local native species	The proposal aims to protect land of high environmental value.
F2 Promote greening and ensure the wellbeing of communities through the protection of local bushland, urban trees, tree canopies and expansion of the Coastal Open Space System (COSS)	The proposal will protect local bushland through appropriate zoning provisions.
F4 Address climate change and its impacts through collaborative strategic planning and responsible land management and consider targets and actions	The proposal encourages responsible land management of environmental land.
RESPONSIBLE	
GOOD GOVERNANCE AND GREAT PARTNERSHIPS	
G1 Build strong relationships and ensure our partners and community share the responsibilities and benefits of putting plans into practice	The proposal will encourage community involvement through the public exhibition process.
G4 Serve the community by providing great customer experience, value for money and quality services	The proposal will serve the community by conserving important environmental land.
BALANCED AND SUSTAINABLE DEVELOPMENT	
I1 Preserve local character and protect our drinking water catchments, heritage and rural areas by concentrating development along transport corridors and town centres east of the M1	The proposal will preserve rural areas through appropriate zoning provisions, particularly in environmental living areas.
I3 Ensure land use planning and development is sustainable and environmentally sound and considers the importance of	The proposal will support development that is sustainable and environmentally

Objective/Requirement		Comment	
	local habitat, green corridors, energy efficiency and stormwater management	sound through appropriate amendments to the land use provisions.	